Groundwater levels in the Upper Big Sandy Designated Groundwater Basin

2024

by
Nolan C. Tanguma
Hydrogeology Section
September 10, 2024



Jared S. Polis Governor

Jason T. Ullmann
State Engineer/Director

Dan Gibbs
Executive Director, DNR

Kevin C. Donegan
Chief, Hydrogeology Section

GROUNDWATER LEVELS IN THE UPPER BIG SANDY DESIGNATED GROUNDWATER BASIN 2024

This report contains the basic groundwater-level data collected in the Upper Big Sandy Designated Ground Water Basin during the spring of 2024. Tabular data are presented for the last ten measurements, and graphical data show the entire water-level monitoring record for each well. Acquisition and publication of this information is a cooperative effort between the Upper Big Sandy Ground Water Management District and the Colorado Division of Water Resources. The project is part of a statewide groundwater-level monitoring program funded by Senate Bill 200 (1987). This legislation directed that a portion of the fees collected for well permit applications be used for a program to monitor groundwater level trends throughout the state.

The wells in this report are listed by well name in numerical order. The maps that follow portray the designated basin boundary, mapped extent of alluvium, and trace of Big Sandy Creek and include:

- Monitoring well location map for the entire Upper Big Sandy designated basin
- Monitoring well locations and well names in the Limon well field (Limon Map)
- Monitoring well locations and well names in the eastern half of the basin (East Map)
- Monitoring well locations and well names in the western half of the basin (West Map)

The report contains groundwater level measurements from 31 wells. Groundwater level measurements for 28 wells were recorded in late February and early March 2024. Depths to groundwater, below ground surface, ranged from 5 to 47 feet, much the same as in years past. In general, wells located closer to the creek channel had shallower water levels. Water levels exceeding 30 feet were associated with wells located in the upland portions of the alluvial valley.

Overall, groundwater levels in wells measured by the Division of Water Resources were higher than 2023 levels. The water levels showed an overall average increase of 1.79 feet as compared to 2023, and most wells were more than one foot higher than in 2023. Long term, 10-year comparisons indicate that water levels:

- a) in the reach around Limon (Limon Map) have increased (0.28 to 2.3 ft);
- b) in the reach between River Bend and Simla (East Map) have generally increased (-3.3 to 4.2 ft);
- c) in the reach between Simla and Ramah Reservoir (West Map) have increased (0.51 to 1.9 ft); and
- d) upstream of Ramah Reservoir (West map) have generally increased (-0.06 to 2.6 ft) since 2014.

An electronic copy of this report is available on the Division of Water Resources website: https://dwr.colorado.gov/services/well-construction-inspection#groundwater-levels

The direct link to the Upper Big Sandy Publication Area on the CDSS webpage:

https://dwr.state.co.us/Tools/GroundWater/WaterLevels?submitButton=Submit&SelectedGeoValue=water DivisionDiv&SelectedPublicationAreaName=UPPER%20BIG%20SANDY&SelectedAguiferName=All

Additionally, all groundwater level data may be accessed and exported using the tools available on the Colorado Decision Support System:

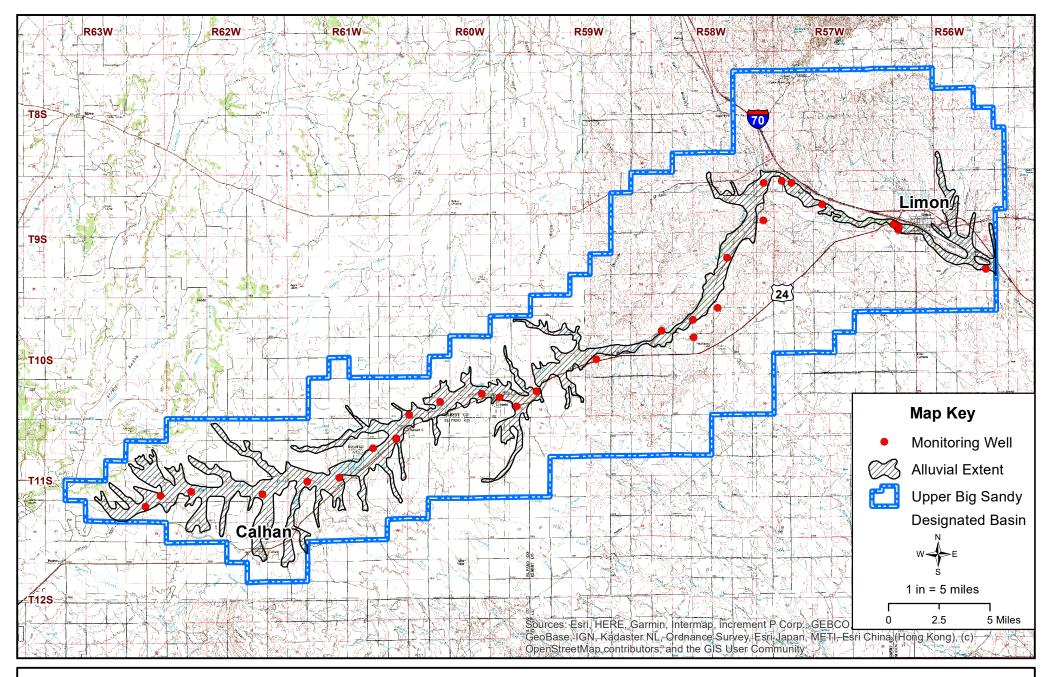
https://dwr.state.co.us/Tools/GroundWater/WaterLevels

or the Colorado Decision Support System MapViewer:

https://dwr.colorado.gov/services/data-information/gis

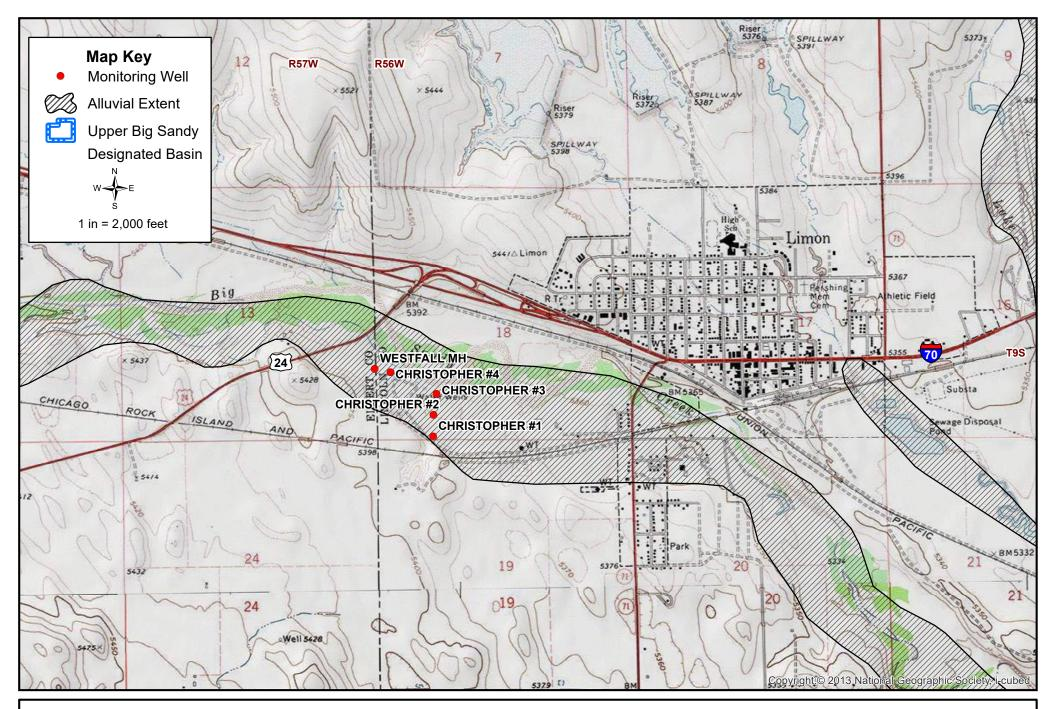
If you have any questions regarding groundwater and the information in this report, please contact the Groundwater Information Desk at (303) 866-3587 or through AskDWR,

https://dwr.state.co.us/Portal/dwr/AskDWR?topicNum=31&officeNum=8



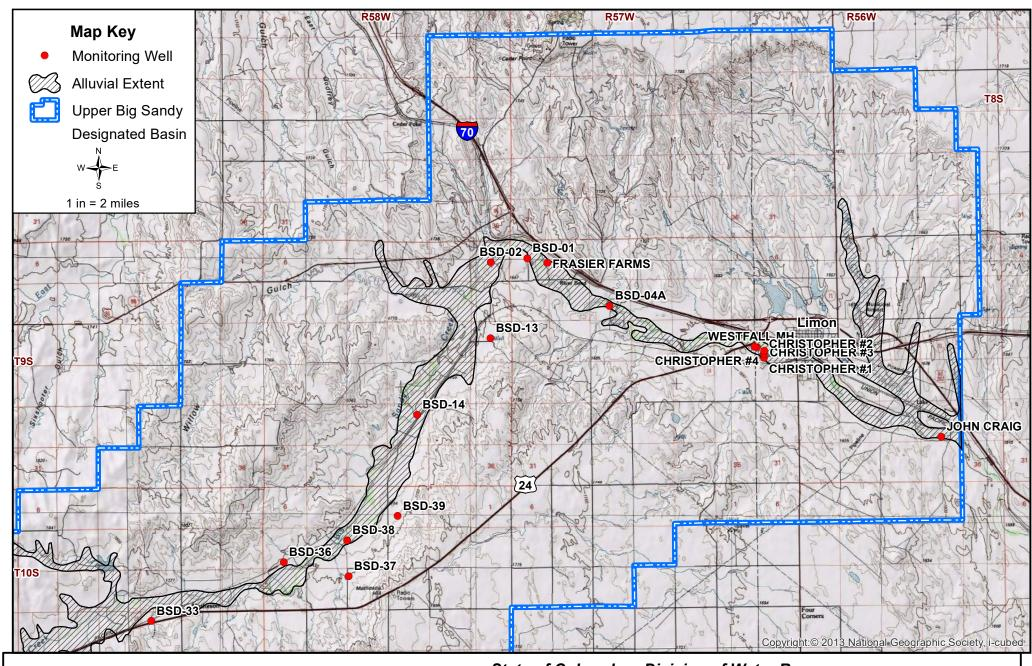


Upper Big Sandy Designated Ground Water Basin Monitoring Well Locations



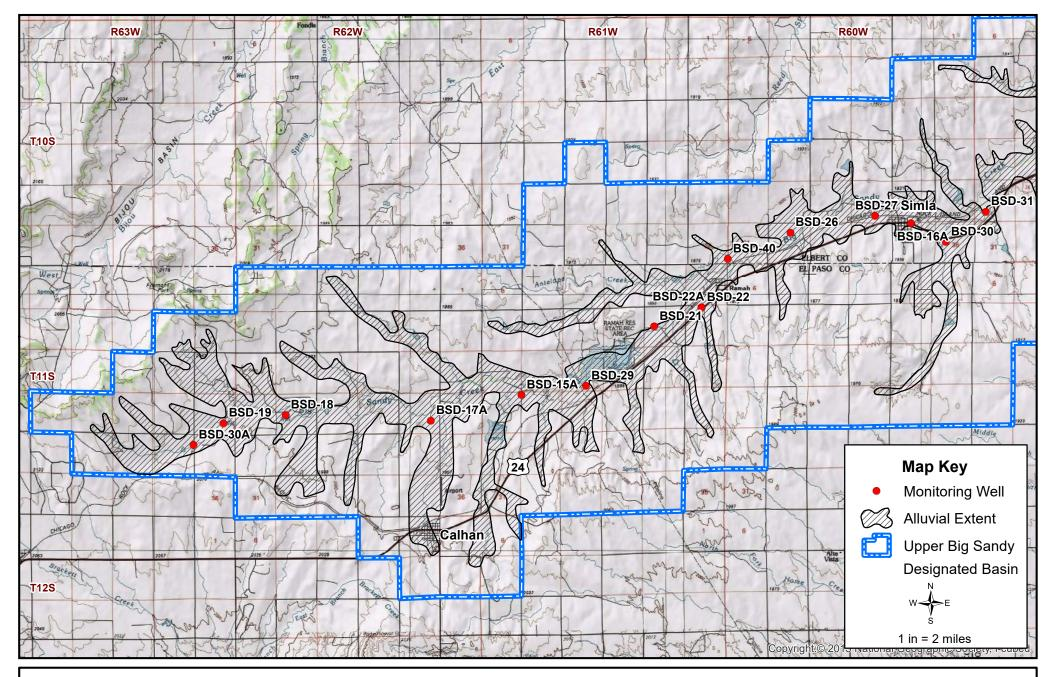


Upper Big Sandy Designated Ground Water Basin Monitoring Well Locations (Limon Map)





Upper Big Sandy Designated Ground Water Basin Monitoring Well Locations (East Map)





Upper Big Sandy Designated Ground Water Basin Monitoring Well Locations (West Map)



Well Name: BSD-01 Permit Number: 37086-M

rmit Number: 37086-M Location Number: SC00905706DBB

WDID: USGS Site ID:

Data Source: DWR Applicant/Contact: UPPER BIG SANDY GWMD

Physical Location

Dist N/S	Dist E/W	Q10	Q40	Q160	Sec	Township	Range	PM	UTMx	UTMy	Location Accuracy
2644 S	2649 E	NW	SE	NW	6	9.0 S	57.0 W	S	601972.4	4350177.5	GPS

Division: 2 District: 67
County: ELBERT

Designated Basin: UPPER BIG SANDY Management District: UPPER BIG SANDY

Construction Information

Surface Elevation (ft): 5520

Well Depth (ft): 65

Depth to Base of Grout (ft): 21

Depth to Top of Perforated Casing (ft): 21

Depth to Bottom of Perforated Casing (ft): 65

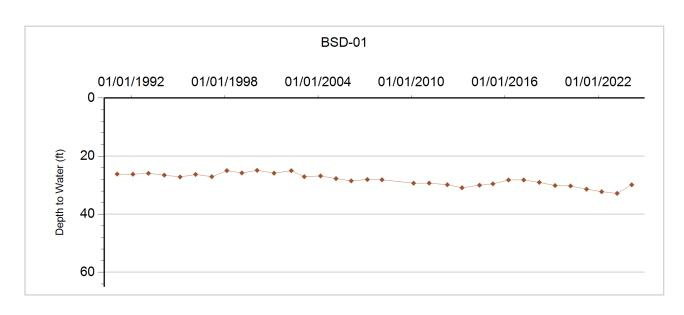
Source Aquifer(s): ALLUVIAL

Well Measurement Summary

Start Date: 02/05/1991 End Date: 03/01/2024

Number of Measurements: 33

Date	Depth to Water Feet Below Land Surface	Elevation of Water (ft)	Change From Previous Measure (ft)
03/01/2024	29.86	5490.14	2.96
03/24/2023	32.82	5487.18	-0.58
03/26/2022	32.24	5487.76	-0.87
04/05/2021	31.37	5488.63	-1.10
03/26/2020	30.27	5489.73	-0.15
03/29/2019	30.12	5489.88	-1.10
03/23/2018	29.02	5490.98	-0.81
03/23/2017	28.21	5491.79	0.00
04/01/2016	28.21	5491.79	1.32
03/31/2015	29.53	5490.47	0.48





DWR

Well Name: BSD-02 Permit Number: 37088-M

WDID: USGS Site ID:

WDID:
Data Source:

Applicant/Contact: UPPER BIG SANDY GWMD

Location Number: SC00905801DBB

Physical Location

Dist N/S	Dist E/W	Q10	Q40	Q160	Sec	Township	Range	PM	UTMx	UTMy	Location Accuracy
2933 N	2691 W	NW	NW	SE	1	9.0 S	58.0 W	S	600544.4	4350015.5	GPS

Division: 2 District: 67
County: ELBERT

Designated Basin: UPPER BIG SANDY Management District: UPPER BIG SANDY

Construction Information

Surface Elevation (ft): 5520

Well Depth (ft): 90

Depth to Base of Grout (ft): 21

Depth to Top of Perforated Casing (ft): 70

Depth to Bottom of Perforated Casing (ft): 90

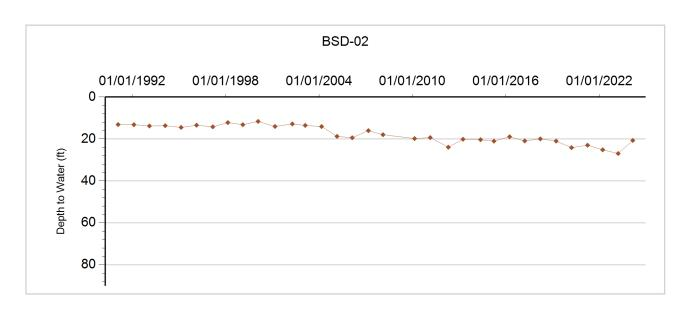
Source Aquifer(s): ALLUVIAL

Well Measurement Summary

Start Date: 02/05/1991 End Date: 03/01/2024

Number of Measurements: 33

Date	Depth to Water Feet Below Land Surface	Elevation of Water (ft)	Change From Previous Measure (ft)
03/01/2024	20.68	5499.32	6.23
03/24/2023	26.91	5493.09	-1.77
03/26/2022	25.14	5494.86	-2.18
04/05/2021	22.96	5497.04	1.14
03/26/2020	24.10	5495.90	-3.12
03/29/2019	20.98	5499.02	-1.04
03/23/2018	19.94	5500.06	0.96
03/23/2017	20.90	5499.10	-1.98
04/01/2016	18.92	5501.08	2.09
03/31/2015	21.01	5498.99	-0.69





DWR

Well Name: BSD-04A Permit Number: 10474-R-R

WDID: **USGS Site ID:**

Applicant/Contact: TOWN OF LIMON

Location Number: SC00905709CAD

Physical Location

Data Source:

Dist N/S	Dist E/W	Q10	Q40	Q160	Sec	Township	Range	PM	UTMx	UTMy	Location Accuracy
3622 N	2712 E	SE	NE	SW	9	9.0 S	57.0 W	S	605198.0	4348311.0	GPS

District: 67 Division: 2 **ELBERT** County:

Designated Basin: **UPPER BIG SANDY** Management District: UPPER BIG SANDY

Construction Information

Surface Elevation (ft): 5458 Well Depth (ft): 53

Depth to Base of Grout (ft):

Depth to Top of Perforated Casing (ft): 33 Depth to Bottom of Perforated Casing (ft): 53

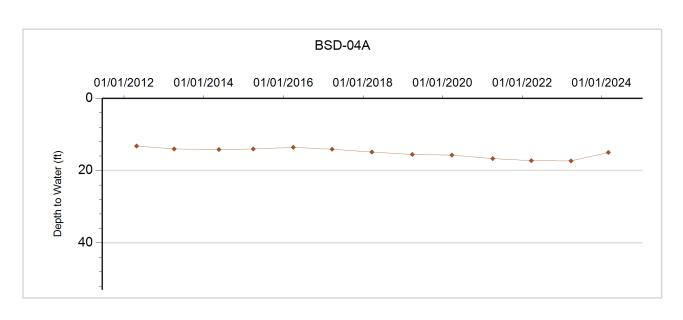
Source Aquifer(s): ALLUVIAL

Well Measurement Summary

Start Date: 04/24/2012 End Date: 03/01/2024

Number of Measurements: 13

Date	Depth to Water Feet Below Land Surface	Elevation of Water (ft)	Change From Previous Measure (ft)
03/01/2024	15.00	5443.00	2.33
03/24/2023	17.33	5440.67	-0.06
03/25/2022	17.27	5440.73	-0.58
04/05/2021	16.69	5441.31	-0.97
03/26/2020	15.72	5442.28	-0.17
03/29/2019	15.55	5442.45	-0.67
03/23/2018	14.88	5443.12	-0.78
03/23/2017	14.10	5443.90	-0.52
04/01/2016	13.58	5444.42	0.46
03/31/2015	14.04	5443.96	0.14





Well Name: BSD-13 Permit Number: 2653-FR

0205495

Data Source: DWR

Location Number: SC00905813ACC

USGS Site ID:

Applicant/Contact: LARRY HUBBARD

Physical Location

WDID:

Dist N/S	Dist E/W	Q10	Q40	Q160	Sec	Township	Range	PM	UTMx	UTMy	Location Accuracy
2864 S	2667 E	SW	SE	NW	13	9.0 S	58.0 W	S	600533.4	4347045.5	GPS

Division: 2 District: 67

County: ELBERT

Designated Basin: UPPER BIG SANDY Management District: UPPER BIG SANDY

Construction Information

Surface Elevation (ft): 5584

Well Depth (ft): 110

Depth to Base of Grout (ft): 10

Depth to Top of Perforated Casing (ft): 60

Depth to Bottom of Perforated Casing (ft): 100

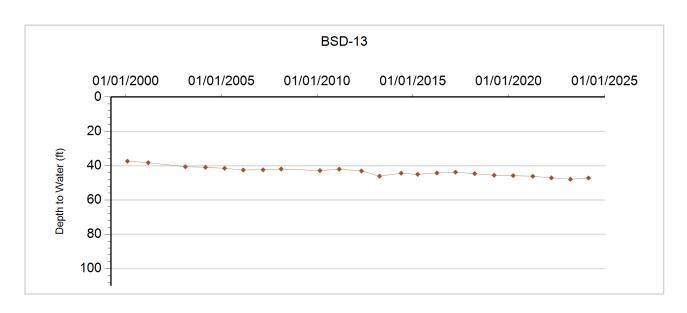
Source Aquifer(s): ALLUVIAL

Well Measurement Summary

Start Date: 02/03/2000 End Date: 03/01/2024

Number of Measurements: 23

Date	Depth to Water Feet Below Land Surface	Elevation of Water (ft)	Change From Previous Measure (ft)
03/01/2024	47.18	5536.82	0.71
03/24/2023	47.89	5536.11	-0.79
03/26/2022	47.10	5536.90	-0.95
04/05/2021	46.15	5537.85	-0.37
03/26/2020	45.78	5538.22	-0.21
03/29/2019	45.57	5538.43	-0.97
03/23/2018	44.60	5539.40	-0.83
03/23/2017	43.77	5540.23	0.47
04/01/2016	44.24	5539.76	0.77
03/31/2015	45.01	5538.99	-0.64





Well Name: BSD-14
Permit Number: 15956-R

10000 K

Data Source: DWR

Location Number: SC00905827ACA

USGS Site ID:

Applicant/Contact: VIVIAN MOCK

Physical Location

WDID:

Dist N/S	Dist E/W	Q10	Q40	Q160	Sec	Township	Range	PM	UTMx	UTMy	Location Accuracy
3763 S	3870 W	NE	SW	NE	27	9.0 S	58.0 W	S	597659.4	4344059.5	GPS

Division: 2 District: 67

County: ELBERT

Designated Basin: UPPER BIG SANDY Management District: UPPER BIG SANDY

Construction Information

Surface Elevation (ft): 5619
Well Depth (ft): 56

Depth to Base of Grout (ft):

Depth to Top of Perforated Casing (ft): 30
Depth to Bottom of Perforated Casing (ft): 55

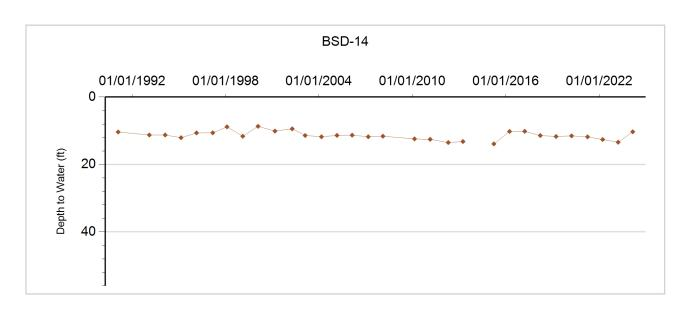
Source Aquifer(s): ALLUVIAL

Well Measurement Summary

Start Date: 02/08/1991 End Date: 03/01/2024

Number of Measurements: 32

Date	Depth to Water Feet Below Land Surface	Elevation of Water (ft)	Change From Previous Measure (ft)
03/01/2024	10.30	5608.70	3.10
03/24/2023	13.40	5605.60	-0.81
03/26/2022	12.59	5606.41	-0.79
04/05/2021	11.80	5607.20	-0.29
03/26/2020	11.51	5607.49	0.19
03/29/2019	11.70	5607.30	-0.29
03/23/2018	11.41	5607.59	-1.25
03/23/2017	10.16	5608.84	0.05
04/01/2016	10.21	5608.79	3.68
03/31/2015	13.89	5605.11	





Well Name: BSD-15A Permit Number: 475-RFP

WDID: **USGS Site ID:**

Data Source: DWR Applicant/Contact: EARNEST MIKITA

Physical Location

Dist N/S	Dist E/W	Q10	Q40	Q160	Sec	Township	Range	PM	UTMx	UTMy	Location Accuracy
345 N	17 W		NW	NW	20	11.0 S	61.0 W	S	564329.0	4326282.0	GPS

District: 67 Division: 2

EL PASO County:

Designated Basin: **UPPER BIG SANDY** Management District: UPPER BIG SANDY

Construction Information

Surface Elevation (ft): 6262 Well Depth (ft): 65

Depth to Base of Grout (ft):

Depth to Top of Perforated Casing (ft): Depth to Bottom of Perforated Casing (ft):

Source Aquifer(s): ALLUVIAL

Well Measurement Summary

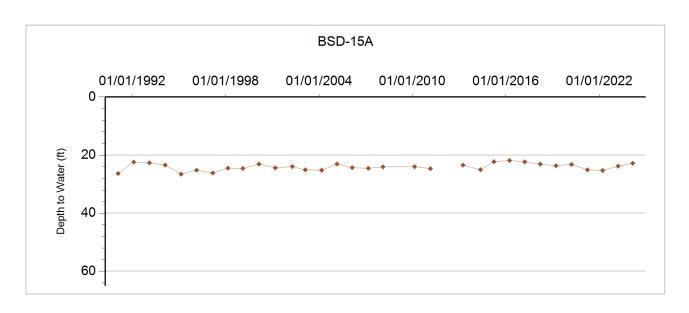
Start Date: 02/06/1991 End Date: 02/29/2024

Number of Measurements: 33

Ten Most Recent Readings

Location Number: SC01106119AA

Date	Depth to Water Feet Below Land Surface	Elevation of Water (ft)	Change From Previous Measure (ft)
02/29/2024	22.80	6239.20	1.00
03/23/2023	23.80	6238.20	1.48
03/25/2022	25.28	6236.72	-0.22
04/02/2021	25.06	6236.94	-1.88
03/25/2020	23.18	6238.82	0.48
03/28/2019	23.66	6238.34	-0.58
03/22/2018	23.08	6238.92	-0.77
03/22/2017	22.31	6239.69	-0.48
03/31/2016	21.83	6240.17	0.42
03/31/2015	22.25	6239.75	2.75





DWR

Well Name: BSD-16A
Permit Number: 37087-M

USGS Site ID:

WDID: Data Source:

Applicant/Contact: UPPER BIG SANDY GWMD

Location Number: SC01006035BAA

Physical Location

Dist N/S	Dist E/W	Q10	Q40	Q160	Sec	Township	Range	PM	UTMx	UTMy	Location Accuracy
39 N	3065 E	NE	NE	NW	35	10.0 S	60.0 W	S	579581.5	4333000.5	GPS

Division: 2 District: 67

County: ELBERT

Designated Basin: UPPER BIG SANDY Management District: UPPER BIG SANDY

Construction Information

Surface Elevation (ft): 5975

Well Depth (ft): 62

Depth to Base of Grout (ft):

Depth to Top of Perforated Casing (ft): 32
Depth to Bottom of Perforated Casing (ft): 62

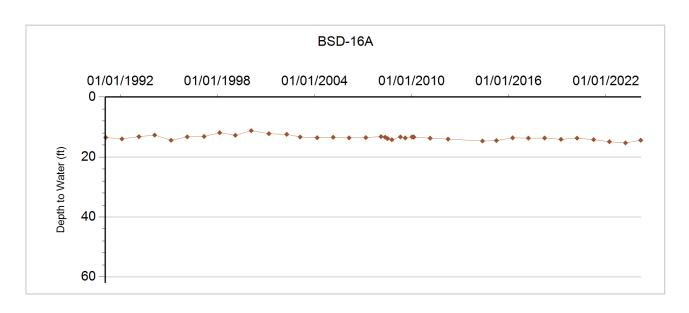
Source Aquifer(s): ALLUVIAL

Well Measurement Summary

Start Date: 02/07/1991 End Date: 02/29/2024

Number of Measurements: 39

Date	Depth to Water Feet Below Land Surface	Elevation of Water (ft)	Change From Previous Measure (ft)
02/29/2024	14.40	5960.60	0.89
03/23/2023	15.29	5959.71	-0.41
03/25/2022	14.88	5960.12	-0.68
04/02/2021	14.20	5960.80	-0.50
03/25/2020	13.70	5961.30	0.39
03/28/2019	14.09	5960.91	-0.42
03/22/2018	13.67	5961.33	0.03
03/22/2017	13.70	5961.30	-0.10
03/31/2016	13.60	5961.40	0.90
03/31/2015	14.50	5960.50	0.14





Well Name: BSD-17A

Permit Number: Location Number: SC01106223DA

WDID: USGS Site ID:

Data Source: DWR Applicant/Contact: MIKE & GERALD HLATKI

Physical Location

Dist N/S	Dist E/W	Q10	Q40	Q160	Sec	Township	Range	PM	UTMx	UTMy	Location Accuracy
3490 N	1194 E		NE	SE	23	11.0 S	62.0 W	S	560783.0	4325262.0	GPS

Division: 2 District: 67
County: EL PASO

Designated Basin: UPPER BIG SANDY Management District: UPPER BIG SANDY

Construction Information

Surface Elevation (ft): 6355
Well Depth (ft): 80

Depth to Base of Grout (ft):

Depth to Top of Perforated Casing (ft): Depth to Bottom of Perforated Casing (ft):

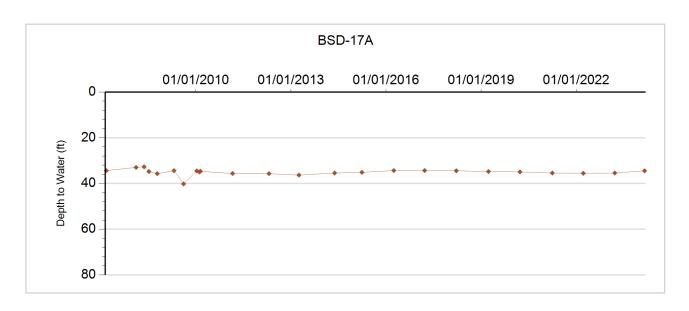
Source Aquifer(s): ALLUVIAL

Well Measurement Summary

Start Date: 03/06/2007 End Date: 02/29/2024

Number of Measurements: 24

Date	Depth to Water Feet Below Land Surface	Elevation of Water (ft)	Change From Previous Measure (ft)
02/29/2024	34.47	6320.53	0.96
03/23/2023	35.43	6319.57	0.11
03/25/2022	35.54	6319.46	-0.11
04/02/2021	35.43	6319.57	-0.49
03/25/2020	34.94	6320.06	-0.17
03/28/2019	34.77	6320.23	-0.33
03/22/2018	34.44	6320.56	-0.10
03/22/2017	34.34	6320.66	0.01
03/31/2016	34.35	6320.65	0.78
03/30/2015	35.13	6319.87	0.30





Well Name: BSD-18
Permit Number: 20183-R-R

ber: 20183-R-R Location Number: SC01106220BC

WDID: USGS Site ID:

Data Source: DWR Applicant/Contact: DENNIS KUCERIK

Physical Location

Dist N/S	Dist E/W	Q10	Q40	Q160	Sec	Township	Range	PM	UTMx	UTMy	Location Accuracy
2671 N	1245 W		NW	SW	20	11.0 S	62.0 W	S	555096.5	4325484.7	GPS

Division: 2 District: 67
County: EL PASO

Designated Basin: UPPER BIG SANDY Management District: UPPER BIG SANDY

Construction Information

Surface Elevation (ft): 6485

Well Depth (ft): 83

Depth to Base of Grout (ft):

Depth to Top of Perforated Casing (ft): 43
Depth to Bottom of Perforated Casing (ft): 83

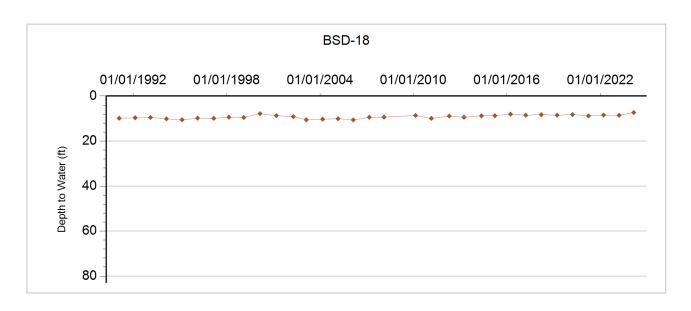
Source Aquifer(s): ALLUVIAL

Well Measurement Summary

Start Date: 02/06/1991 End Date: 02/29/2024

Number of Measurements: 33

Date	Depth to Water Feet Below Land Surface	Elevation of Water (ft)	Change From Previous Measure (ft)
02/29/2024	7.31	6477.69	1.22
03/23/2023	8.53	6476.47	-0.10
03/25/2022	8.43	6476.57	0.38
04/02/2021	8.81	6476.19	-0.59
03/25/2020	8.22	6476.78	0.27
03/28/2019	8.49	6476.51	-0.22
03/22/2018	8.27	6476.73	0.23
03/22/2017	8.50	6476.50	-0.45
03/31/2016	8.05	6476.95	0.66
03/30/2015	8.71	6476.29	0.07





Well Name: **BSD-19** Permit Number: 13038-F

WDID:

USGS Site ID:

Applicant/Contact: WAYNE TURNER

Location Number: SC01106324DB

Data Source: DWR

Physical Location

Dist N/S	Dist E/W	Q10	Q40	Q160	Sec	Township	Range	PM	UTMx	UTMy	Location Accuracy
3683 N	3794 W		NW	SE	24	11.0 S	63.0 W	S	552662.5	4325163.8	GPS

District: 67 Division: 2 **EL PASO** County:

Designated Basin: **UPPER BIG SANDY** Management District: UPPER BIG SANDY

Construction Information

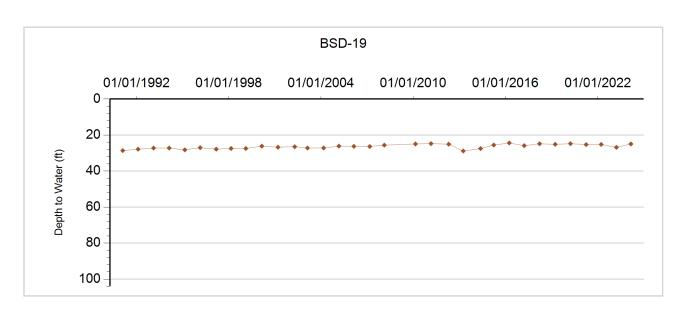
Surface Elevation (ft): 6575 Well Depth (ft): 104 Depth to Base of Grout (ft): 12 Depth to Top of Perforated Casing (ft): 36 Depth to Bottom of Perforated Casing (ft): 104 Source Aquifer(s): ALLUVIAL

Well Measurement Summary

Start Date: 02/06/1991 End Date: 02/29/2024

Number of Measurements: 33

Date	Depth to Water Feet Below Land Surface	Elevation of Water (ft)	Change From Previous Measure (ft)
02/29/2024	24.92	6550.08	1.89
03/23/2023	26.81	6548.19	-1.63
03/25/2022	25.18	6549.82	0.08
04/02/2021	25.26	6549.74	-0.50
03/25/2020	24.76	6550.24	0.38
03/28/2019	25.14	6549.86	-0.33
03/22/2018	24.81	6550.19	1.05
03/22/2017	25.86	6549.14	-1.49
03/31/2016	24.37	6550.63	1.14
03/30/2015	25.51	6549.49	1.99





Well Name: BSD-21 Permit Number: 10282-FP

USGS Site ID:

WDID:

Data Source: DWR Applicant/Contact: JOHN MIKITA

Physical Location

Dist N/S	Dist E/W	Q10	Q40	Q160	Sec	Township	Range	PM	UTMx	UTMy	Location Accuracy
2703 S	1296 W		SW	NW	11	11.0 S	61.0 W	S	569530.5	4328960.6	GPS

Division: 2 District: 67
County: EL PASO

Designated Basin: UPPER BIG SANDY Management District: UPPER BIG SANDY

Construction Information

Surface Elevation (ft): 6143
Well Depth (ft): 53
Depth to Base of Grout (ft):

Depth to Top of Perforated Casing (ft): 23
Depth to Bottom of Perforated Casing (ft): 53

Source Aquifer(s): ALLUVIAL

Well Measurement Summary

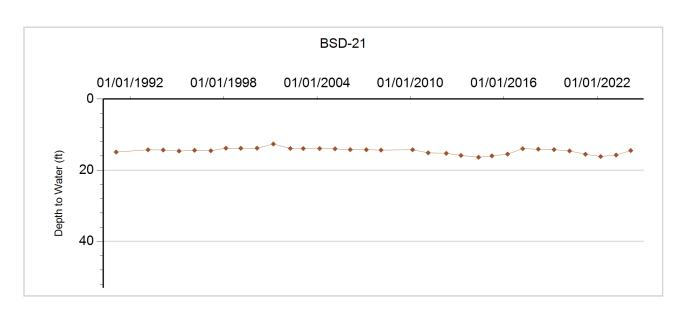
Start Date: 02/06/1991 End Date: 02/29/2024

Number of Measurements: 32

Ten Most Recent Readings

Location Number: SC01106111BD

Date	Depth to Water Feet Below Land Surface	Elevation of Water (ft)	Change From Previous Measure (ft)
02/29/2024	14.45	6128.55	1.26
03/23/2023	15.71	6127.29	0.42
03/25/2022	16.13	6126.87	-0.64
04/02/2021	15.49	6127.51	-0.93
03/25/2020	14.56	6128.44	-0.37
03/28/2019	14.19	6128.81	-0.13
03/22/2018	14.06	6128.94	-0.12
03/22/2017	13.94	6129.06	1.52
03/31/2016	15.46	6127.54	0.49
03/30/2015	15.95	6127.05	0.39





Well Name: BSD-22 Permit Number: 1652-RFP

USGS Site ID:

WDID:

WR Applicant/Co

Data Source: DWR

Applicant/Contact: PAUL WINGARD

Location Number: SC01106112BA

Physical Location

Dist N/S	Dist E/W	Q10	Q40	Q160	Sec	Township	Range	PM	UTMx	UTMy	Location Accuracy
229 N	3310 E		NE	NW	12	11.0 S	61.0 W	S	571382.5	4329700.6	GPS

Division: 2 District: 67

County: EL PASO

Designated Basin: UPPER BIG SANDY Management District: UPPER BIG SANDY

Construction Information

Surface Elevation (ft): 6130
Well Depth (ft): 76

Depth to Base of Grout (ft):

Depth to Top of Perforated Casing (ft): Depth to Bottom of Perforated Casing (ft):

Source Aquifer(s): ALLUVIAL

Well Measurement Summary

Start Date: 02/06/1991 End Date: 02/29/2024

Number of Measurements: 36

Date	Depth to Water Feet Below Land Surface	Elevation of Water (ft)	Change From Previous Measure (ft)
02/29/2024	30.40	6099.60	1.45
03/25/2022	31.85	6098.15	0.63
04/02/2021	32.48	6097.52	-0.16
03/25/2020	32.32	6097.68	-2.20
03/28/2019	30.12	6099.88	-1.10
03/22/2018	29.02	6100.98	-0.19
03/22/2017	28.83	6101.17	1.18
03/31/2016	30.01	6099.99	1.00
03/30/2015	31.01	6098.99	
05/21/2014			





Well Name: BSD-22A

Permit Number: 1652-RFP-

R

WDID: USGS Site ID:

Data Source: DWR Applicant/Contact:

Physical Location

Dist N/S	Dist E/W	Q10	Q40	Q160	Sec	Township	Range	PM	UTMx	UTMy	Location Accuracy
202 N	3310 E		NE	NW	12	11.0 S	61.0 W	S	571382.0	4329709.0	GPS

Division: 2 District: 67
County: EL PASO

Designated Basin: UPPER BIG SANDY Management District: UPPER BIG SANDY

Construction Information

Surface Elevation (ft): 6127

Well Depth (ft): 76

Depth to Base of Grout (ft): 20

Depth to Top of Perforated Casing (ft): 36

Depth to Bottom of Perforated Casing (ft): 76

Source Aquifer(s): ALLUVIAL

Well Measurement Summary

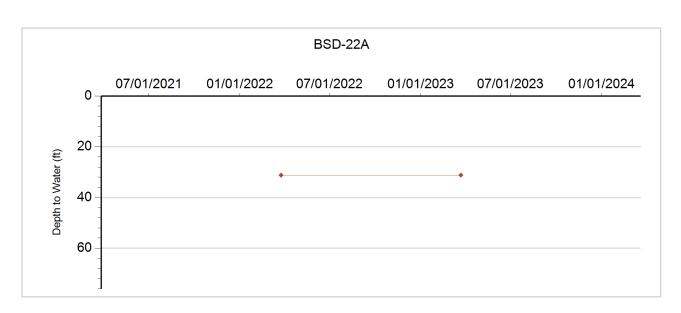
Start Date: 03/25/2022 End Date: 03/23/2023

Number of Measurements: 2

Ten Most Recent Readings

Location Number: SC01106112BA

Date	Depth to Water Feet Below Land Surface	Elevation of Water (ft)	Change From Previous Measure (ft)
03/23/2023	31.18	6095.82	0.02
03/25/2022	31.20	6095.80	





Well Name: BSD-26

Permit Number: Location Number: SC01006032AC

WDID: USGS Site ID:

Data Source: DWR Applicant/Contact: BADLY SCATTERED CATTLE CO

Physical Location

Dist N/S	Dist E/W	Q10	Q40	Q160	Sec	Township	Range	PM	UTMx	UTMy	Location Accuracy
3950 S	2842 W		SW	NE	32	10.0 S	60.0 W	S	574863.5	4332625.5	GPS

Division: 2 District: 67

County: ELBERT

Designated Basin: UPPER BIG SANDY Management District: UPPER BIG SANDY

Construction Information

Surface Elevation (ft): 6015

Well Depth (ft):

Depth to Base of Grout (ft):

Depth to Top of Perforated Casing (ft): Depth to Bottom of Perforated Casing (ft):

Source Aquifer(s): ALLUVIAL

Well Measurement Summary

Start Date: 02/07/1991 End Date: 02/29/2024

Number of Measurements: 38

Date	Depth to Water Feet Below Land Surface	Elevation of Water (ft)	Change From Previous Measure (ft)
02/29/2024	17.27	5997.73	-0.39
03/23/2023	16.88	5998.12	0.04
03/25/2022	16.92	5998.08	1.03
04/02/2021	17.95	5997.05	-1.72
03/25/2020	16.23	5998.77	1.51
03/28/2019	17.74	5997.26	-2.03
03/22/2018	15.71	5999.29	0.04
03/22/2017	15.75	5999.25	0.02
03/31/2016	15.77	5999.23	1.09
03/31/2015	16.86	5998.14	1.40





Well Name: BSD-27
Permit Number: 10246-F

WDID: USGS Site ID:

Data Source: DWR

Applicant/Contact: MARYANN MCKIM

Location Number: SC01006027DC

Physical Location

Dist N/S	Dist E/W	Q10	Q40	Q160	Sec	Township	Range	PM	UTMx	UTMy	Location Accuracy
927 S	3072 W		SW	SE	27	10.0 S	60.0 W	S	578177.5	4333285.5	GPS

Division: 2 District: 67
County: ELBERT

Designated Basin: UPPER BIG SANDY Management District: UPPER BIG SANDY

Construction Information

Surface Elevation (ft): 5978
Well Depth (ft): 56

Depth to Base of Grout (ft):

Depth to Top of Perforated Casing (ft): Depth to Bottom of Perforated Casing (ft):

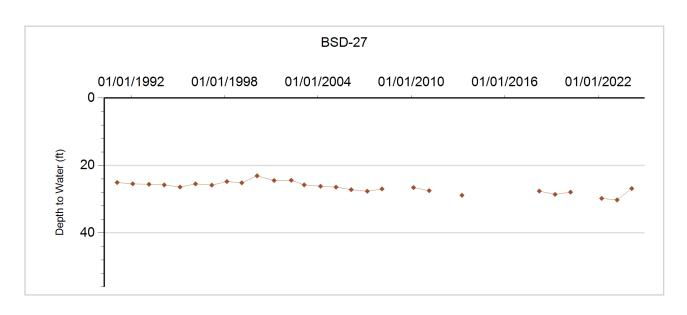
Source Aquifer(s): ALLUVIAL

Well Measurement Summary

Start Date: 02/07/1991 End Date: 02/29/2024

Number of Measurements: 31

Date	Depth to Water Feet Below Land Surface	Elevation of Water (ft)	Change From Previous Measure (ft)
02/29/2024	26.83	5951.17	3.38
03/23/2023	30.21	5947.79	-0.44
03/25/2022	29.77	5948.23	
04/01/2021			
03/25/2020	27.91	5950.09	0.66
03/28/2019	28.57	5949.43	-0.97
03/22/2018	27.60	5950.40	
05/21/2014			
04/03/2013	28.84	5949.16	
04/23/2012			





Well Name: BSD-29
Permit Number: 9446-FP

USGS Site ID:

WDID:

Applicant/Contact: ROGER WOODARD

Location Number: SC01106116DC

Data Source: DWR

Physical Location

Dist N/S	Dist E/W	Q10	Q40	Q160	Sec	Township	Range	РМ	UTMx	UTMy	Location Accuracy
673 S	3067 W		SW	SE	16	11.0 S	61.0 W	S	566861.5	4326625.6	GPS

Division: 2 District: 67

County: EL PASO

Designated Basin: UPPER BIG SANDY Management District: UPPER BIG SANDY

Construction Information

Surface Elevation (ft): 6200

Well Depth (ft): 50

Depth to Base of Grout (ft):

Depth to Top of Perforated Casing (ft): 35
Depth to Bottom of Perforated Casing (ft): 50

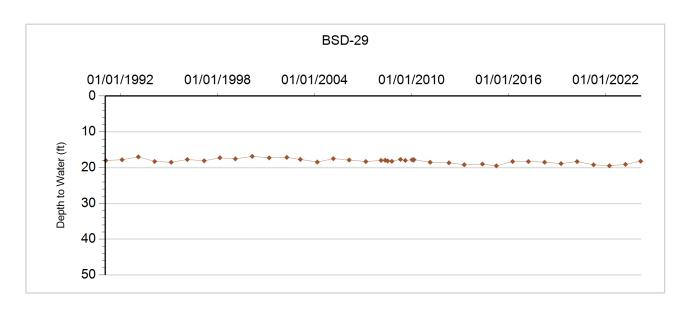
Source Aquifer(s): ALLUVIAL

Well Measurement Summary

Start Date: 02/06/1991 End Date: 02/29/2024

Number of Measurements: 40

Date	Depth to Water Feet Below Land Surface	Elevation of Water (ft)	Change From Previous Measure (ft)
02/29/2024	18.21	6181.79	0.88
03/23/2023	19.09	6180.91	0.40
03/25/2022	19.49	6180.51	-0.29
04/01/2021	19.20	6180.80	-0.90
03/25/2020	18.30	6181.70	0.58
03/28/2019	18.88	6181.12	-0.39
03/22/2018	18.49	6181.51	-0.20
03/22/2017	18.29	6181.71	-0.01
03/31/2016	18.28	6181.72	1.22
03/30/2015	19.50	6180.50	-0.50





Well Name: BSD-30 Permit Number: 4339-FP

WDID: USGS Site ID:

WDID. USGS SILE ID.

Data Source: DWR Applicant/Contact: LYLE HAMACHER

Physical Location

Dist N/S	Dist E/W	Q10	Q40	Q160	Sec	Township	Range	PM	UTMx	UTMy	Location Accuracy
2702 S	3596 E		SE	NW	36	10.0 S	60.0 W	S	580949.5	4332269.5	GPS

Division: 2 District: 67

County: ELBERT

Designated Basin: UPPER BIG SANDY Management District: UPPER BIG SANDY

Construction Information

Surface Elevation (ft): 5925

Well Depth (ft): 50

Depth to Base of Grout (ft):

Depth to Top of Perforated Casing (ft): 20
Depth to Bottom of Perforated Casing (ft): 50

Source Aquifer(s): ALLUVIAL

Well Measurement Summary

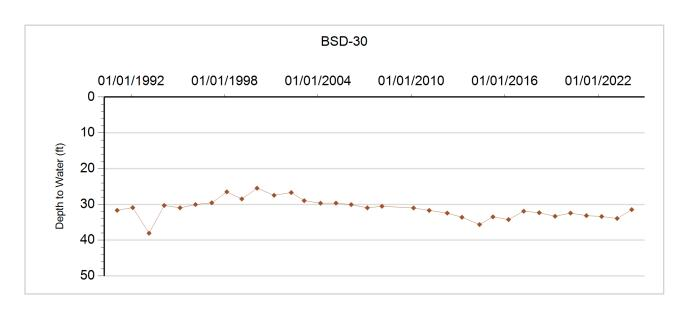
Start Date: 02/07/1991 End Date: 02/29/2024

Number of Measurements: 33

Ten Most Recent Readings

Location Number: SC01006036BC

Date	Depth to Water Feet Below Land Surface	Elevation of Water (ft)	Change From Previous Measure (ft)
02/29/2024	31.46	5893.54	2.47
03/23/2023	33.93	5891.07	-0.55
03/25/2022	33.38	5891.62	-0.24
04/02/2021	33.14	5891.86	-0.71
03/25/2020	32.43	5892.57	0.89
03/28/2019	33.32	5891.68	-0.99
03/22/2018	32.33	5892.67	-0.42
03/22/2017	31.91	5893.09	2.33
03/31/2016	34.24	5890.76	-0.76
03/31/2015	33.48	5891.52	2.15





Well Name: BSD-30A Permit Number: 37089-M

USGS Site ID:

WDID:
Data Source: DWR

Applicant/Contact: UPPER BIG SANDY GWMD

Location Number: SC01106326AD

Physical Location

Dist N/S	Dist E/W	Q10	Q40	Q160	Sec	Township	Range	PM	UTMx	UTMy	Location Accuracy
1248 N	76 E		NE	NE	26	11.0 S	63.0 W	S	551486.5	4324313.8	GPS

Division: 2 District: 67
County: EL PASO

Designated Basin: UPPER BIG SANDY Management District: UPPER BIG SANDY

Construction Information

Surface Elevation (ft): 6625

Well Depth (ft): 95

Depth to Base of Grout (ft): 21

Depth to Top of Perforated Casing (ft): 64

Depth to Bottom of Perforated Casing (ft): 95

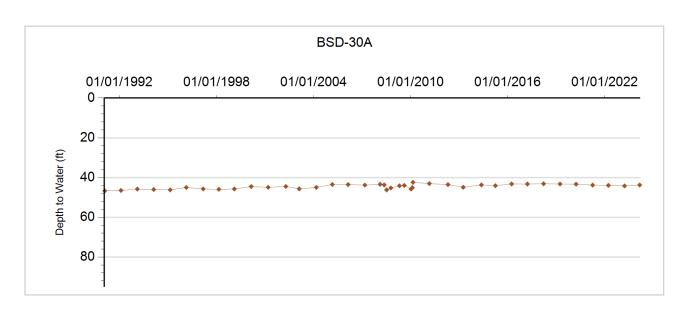
Source Aquifer(s): ALLUVIAL

Well Measurement Summary

Start Date: 02/06/1991 End Date: 02/29/2024

Number of Measurements: 40

Date	Depth to Water Feet Below Land Surface	Elevation of Water (ft)	Change From Previous Measure (ft)
02/29/2024	43.76	6581.24	0.46
03/23/2023	44.22	6580.78	-0.27
03/25/2022	43.95	6581.05	-0.15
04/02/2021	43.80	6581.20	-0.48
03/25/2020	43.32	6581.68	-0.08
03/28/2019	43.24	6581.76	-0.12
03/22/2018	43.12	6581.88	0.14
03/22/2017	43.26	6581.74	-0.05
03/31/2016	43.21	6581.79	0.89
03/30/2015	44.10	6580.90	-0.40





Well Name: **BSD-31**

Permit Number: Location Number: SC01005930CA

WDID: **USGS Site ID:**

Data Source: DWR Applicant/Contact: LASATER RANCH

Physical Location

Dist N/S	Dist E/W	Q10	Q40	Q160	Sec	Township	Range	PM	UTMx	UTMy	Location Accuracy
1258 S	3722 E		SE	SW	30	10.0 S	59.0 W	S	582518.5	4333444.5	GPS

District: 67 Division: 2

ELBERT County:

Designated Basin: **UPPER BIG SANDY** Management District: UPPER BIG SANDY

Construction Information

Surface Elevation (ft): 5895 32

Well Depth (ft):

Depth to Base of Grout (ft):

Depth to Top of Perforated Casing (ft): Depth to Bottom of Perforated Casing (ft):

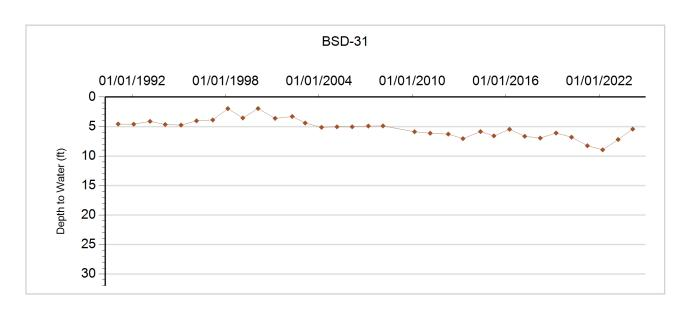
Source Aquifer(s): ALLUVIAL

Well Measurement Summary

Start Date: 02/07/1991 End Date: 02/29/2024

Number of Measurements: 33

Date	Depth to Water Feet Below Land Surface	Elevation of Water (ft)	Change From Previous Measure (ft)
02/29/2024	5.43	5889.57	1.77
03/23/2023	7.20	5887.80	1.74
03/25/2022	8.94	5886.06	-0.69
04/02/2021	8.25	5886.75	-1.45
03/25/2020	6.80	5888.20	-0.70
03/28/2019	6.10	5888.90	0.85
03/22/2018	6.95	5888.05	-0.30
03/22/2017	6.65	5888.35	-1.19
03/31/2016	5.46	5889.54	1.12
03/31/2015	6.58	5888.42	-0.73





Well Name: BSD-33 Permit Number: 3997-F

D: USGS Site ID:

WDID:

Applicant/Contact: ALFERD GIECK

Location Number: SC01005922BA

Data Source: DWR

Physical Location

Dist N/S	Dist E/W	Q10	Q40	Q160	Sec	Township	Range	PM	UTMx	UTMy	Location Accuracy
1182 N	3892 E		NE	NW	22	10.0 S	59.0 W	S	587251.5	4335979.5	GPS

Division: 2 District: 67

County: ELBERT

Designated Basin: UPPER BIG SANDY Management District: UPPER BIG SANDY

Construction Information

Surface Elevation (ft): 5815
Well Depth (ft): 53

Depth to Base of Grout (ft):

Depth to Top of Perforated Casing (ft): 24
Depth to Bottom of Perforated Casing (ft): 53

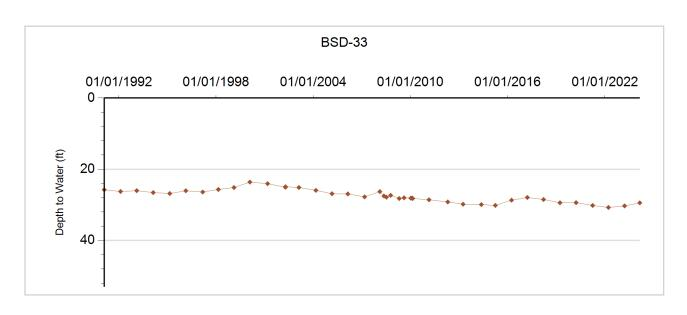
Source Aquifer(s): ALLUVIAL

Well Measurement Summary

Start Date: 02/07/1991 End Date: 02/29/2024

Number of Measurements: 41

Date	Depth to Water Feet Below Land Surface	Elevation of Water (ft)	Change From Previous Measure (ft)
02/29/2024	29.42	5785.58	0.86
03/23/2023	30.28	5784.72	0.43
03/25/2022	30.71	5784.29	-0.55
04/02/2021	30.16	5784.84	-0.80
03/25/2020	29.36	5785.64	0.03
03/28/2019	29.39	5785.61	-0.91
03/22/2018	28.48	5786.52	-0.57
03/22/2017	27.91	5787.09	0.76
03/31/2016	28.67	5786.33	1.47
03/31/2015	30.14	5784.86	-0.23





Well Name: BSD-36 Permit Number: 16983-S

rmit Number: 16983-S Location Number: SC01005807CD

WDID: USGS Site ID:

Data Source: DWR Applicant/Contact: LINDA GLOVER

Physical Location

Dist N/S	Dist E/W	Q10	Q40	Q160	Sec	Township	Range	PM	UTMx	UTMy	Location Accuracy
750 S	2924 E		SE	SW	7	10.0 S	58.0 W	S	592443.5	4338276.5	GPS

Division: 2 District: 67

County: ELBERT

Designated Basin: UPPER BIG SANDY Management District: UPPER BIG SANDY

Construction Information

Surface Elevation (ft): 5733
Well Depth (ft): 60

Depth to Base of Grout (ft):

Depth to Top of Perforated Casing (ft): Depth to Bottom of Perforated Casing (ft):

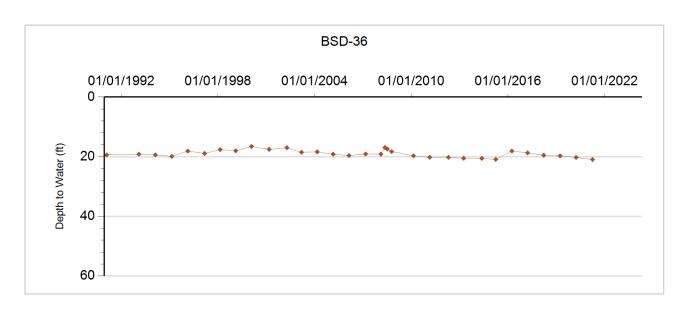
Source Aquifer(s): ALLUVIAL

Well Measurement Summary

Start Date: 02/08/1991 End Date: 02/29/2024

Number of Measurements: 34

Date	Depth to Water Feet Below Land Surface	Elevation of Water (ft)	Change From Previous Measure (ft)
02/29/2024			
03/26/2022			
04/02/2021	20.95	5712.05	-0.70
03/25/2020	20.25	5712.75	-0.53
03/28/2019	19.72	5713.28	-0.23
03/22/2018	19.49	5713.51	-0.77
03/22/2017	18.72	5714.28	-0.62
03/31/2016	18.10	5714.90	2.79
03/31/2015	20.89	5712.11	-0.32
05/20/2014	20.57	5712.43	-0.05





Well Name: BSD-38

Permit Number: Location Number: SC01005809BC

WDID: USGS Site ID:

Data Source: DWR Applicant/Contact: LASATER RANCH

Physical Location

Dist N/S	Dist E/W	Q10	Q40	Q160	Sec	Township	Range	PM	UTMx	UTMy	Location Accuracy
3501 S	20 W		SW	NW	9	10.0 S	58.0 W	S	594923.4	4339130.5	GPS

Division: 2 District: 67

County: ELBERT

Designated Basin: UPPER BIG SANDY Management District: UPPER BIG SANDY

Construction Information

Surface Elevation (ft): 5683
Well Depth (ft): 46

Depth to Base of Grout (ft):

Depth to Top of Perforated Casing (ft): Depth to Bottom of Perforated Casing (ft):

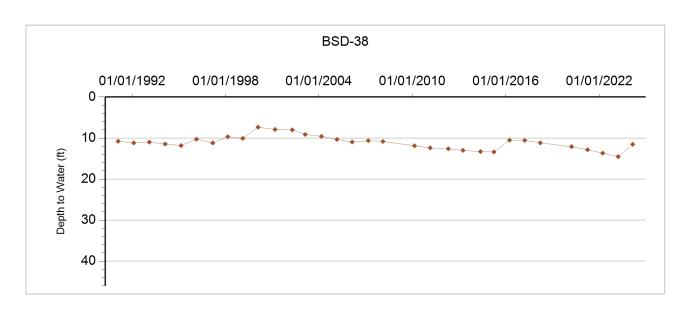
Source Aquifer(s): ALLUVIAL

Well Measurement Summary

Start Date: 02/08/1991 End Date: 02/29/2024

Number of Measurements: 32

Date	Depth to Water Feet Below Land Surface	Elevation of Water (ft)	Change From Previous Measure (ft)
02/29/2024	11.52	5671.48	3.00
03/24/2023	14.52	5668.48	-0.86
03/26/2022	13.66	5669.34	-0.83
04/05/2021	12.83	5670.17	-0.75
03/26/2020	12.08	5670.92	-0.92
03/23/2018	11.16	5671.84	-0.61
03/22/2017	10.55	5672.45	-0.05
04/01/2016	10.50	5672.50	2.87
03/31/2015	13.37	5669.63	-0.09
05/20/2014	13.28	5669.72	-0.29





Well Name: **BSD-39** Permit Number: 57234-

WDID: **USGS Site ID:**

Data Source: DWR Applicant/Contact: LASATER RANCH

Physical Location

Dist N/S	Dist E/W	Q10	Q40	Q160	Sec	Township	Range	PM	UTMx	UTMy	Location Accuracy
1297 S	1290 W		SW	SW	3	10.0 S	58.0 W	S	596902.4	4340079.5	GPS

Division: 2 District: 67 **ELBERT** County:

Designated Basin: **UPPER BIG SANDY** Management District: UPPER BIG SANDY

Construction Information

Surface Elevation (ft): 5688 Well Depth (ft): 87 Depth to Base of Grout (ft):

Depth to Top of Perforated Casing (ft):

67 Depth to Bottom of Perforated Casing (ft): 87

Source Aquifer(s): ALLUVIAL

Well Measurement Summary

Start Date: 02/08/1991 End Date: 03/26/2022

Number of Measurements: 26

Ten Most Recent Readings

Location Number: SC01005803BC

Date	Depth to Water Feet Below Land Surface	Elevation of Water (ft)	Change From Previous Measure (ft)
03/26/2022			
04/05/2021	52.02	5635.98	-0.69
03/26/2020	51.33	5636.67	-0.12
03/29/2019	51.21	5636.79	-0.50
03/23/2018	50.71	5637.29	-0.26
03/23/2017	50.45	5637.55	0.95
04/01/2016	51.40	5636.60	1.35
03/30/2015	52.75	5635.25	0.84
05/20/2014	53.59	5634.41	
04/03/2013			





Well Name: BSD-40 Permit Number: 239238-

inber: 239236-

WDID:

DWR

Location Number: SC01006136DD

USGS Site ID:

Applicant/Contact: KENT GREENWOOD

Physical Location

Data Source:

Dist N/S	Dist E/W	Q10	Q40	Q160	Sec	Township	Range	PM	UTMx	UTMy	Location Accuracy
633 S	7 E		SE	SE	36	10.0 S	61.0 W	S	572412.0	4331606.0	GPS

Division: 2 District: 67

County: ELBERT

Designated Basin: UPPER BIG SANDY Management District: UPPER BIG SANDY

Construction Information

Surface Elevation (ft): 6062

Well Depth (ft): 43

Depth to Base of Grout (ft):

Depth to Top of Perforated Casing (ft): 18
Depth to Bottom of Perforated Casing (ft): 38

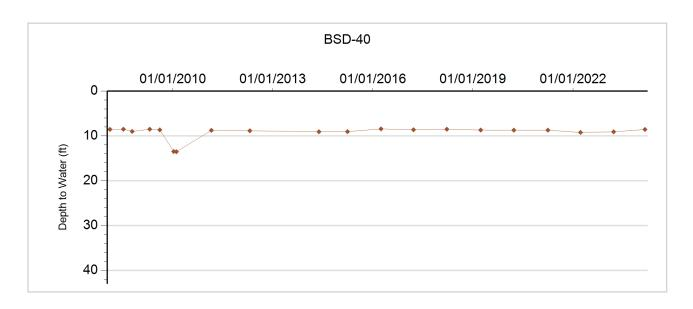
Source Aquifer(s): ALLUVIAL

Well Measurement Summary

Start Date: 02/13/2008 End Date: 02/29/2024

Number of Measurements: 20

Date	Depth to Water Feet Below Land Surface	Elevation of Water (ft)	Change From Previous Measure (ft)
02/29/2024	8.58	6053.42	0.52
03/23/2023	9.10	6052.90	0.14
03/25/2022	9.24	6052.76	-0.51
04/02/2021	8.73	6053.27	0.00
03/25/2020	8.73	6053.27	-0.02
03/28/2019	8.71	6053.29	-0.19
03/22/2018	8.52	6053.48	0.12
03/22/2017	8.64	6053.36	-0.19
03/31/2016	8.45	6053.55	0.61
03/30/2015	9.06	6052.94	0.03





Well Name: CHRISTOPHER #1

Permit Number: SC00905618CCD

WDID: USGS Site ID:

Data Source: DWR Applicant/Contact: TOWN OF LIMON

Physical Location

Dist N/S	Dist E/W	Q10	Q40	Q160	Sec	Township	Range	PM	UTMx	UTMy	Location Accuracy
34 S	1165 W	SE	SW	SW	18	9.0 S	56.0 W	S	611241.0	4346281.0	GPS

Division: 2 District: 67
County: LINCOLN

Designated Basin: UPPER BIG SANDY Management District: UPPER BIG SANDY

Construction Information

Surface Elevation (ft): 5372
Well Depth (ft): 26

Depth to Base of Grout (ft):

Depth to Top of Perforated Casing (ft): Depth to Bottom of Perforated Casing (ft):

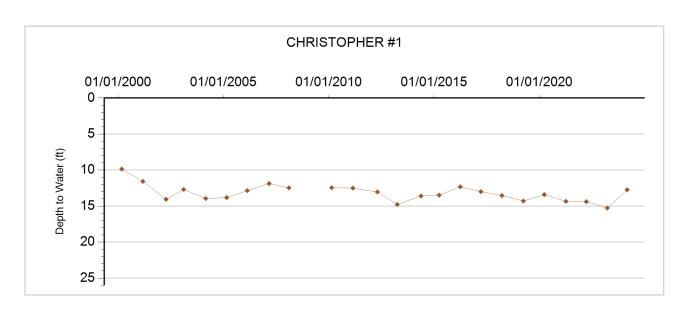
Source Aquifer(s): ALLUVIAL

Well Measurement Summary

Start Date: 03/08/2000 End Date: 03/01/2024

Number of Measurements: 25

Date	Depth to Water Feet Below Land Surface	Elevation of Water (ft)	Change From Previous Measure (ft)
03/01/2024	12.73	5359.27	2.53
03/24/2023	15.26	5356.74	-0.88
03/25/2022	14.38	5357.62	-0.04
04/05/2021	14.34	5357.66	-0.94
03/26/2020	13.40	5358.60	0.89
03/29/2019	14.29	5357.71	-0.76
03/23/2018	13.53	5358.47	-0.54
03/23/2017	12.99	5359.01	-0.67
04/01/2016	12.32	5359.68	1.16
03/31/2015	13.48	5358.52	0.12





Well Name: CHRISTOPHER #2

Permit Number: SC00905618CCD

WDID: USGS Site ID:

Data Source: DWR Applicant/Contact: TOWN OF LIMON

Physical Location

Dist N/S	Dist E/W	Q10	Q40	Q160	Sec	Township	Range	PM	UTMx	UTMy	Location Accuracy
486 S	1183 W	SE	SW	SW	18	9.0 S	56.0 W	S	611243.0	4346419.0	GPS

Division: 2 District: 67
County: LINCOLN

Designated Basin: UPPER BIG SANDY Management District: UPPER BIG SANDY

Construction Information

Surface Elevation (ft): 5370
Well Depth (ft): 24

Depth to Base of Grout (ft):

Depth to Top of Perforated Casing (ft): Depth to Bottom of Perforated Casing (ft):

Source Aquifer(s): ALLUVIAL

Well Measurement Summary

Start Date: 03/08/2000 End Date: 03/01/2024

Number of Measurements: 26

Date	Depth to Water Feet Below Land Surface	Elevation of Water (ft)	Change From Previous Measure (ft)
03/01/2024	10.10	5359.90	2.48
03/24/2023	12.58	5357.42	-0.93
03/25/2022	11.65	5358.35	0.01
04/05/2021	11.66	5358.34	-0.92
03/26/2020	10.74	5359.26	0.90
03/29/2019	11.64	5358.36	-0.74
03/23/2018	10.90	5359.10	-0.60
03/23/2017	10.30	5359.70	-0.78
04/01/2016	9.52	5360.48	1.30
03/31/2015	10.82	5359.18	0.09





Well Name: CHRISTOPHER #3

Permit Number: SC00905618CCA

WDID: USGS Site ID:

Data Source: DWR Applicant/Contact: TOWN OF LIMON

Physical Location

Dist N/S	Dist E/W	Q10	Q40	Q160	Sec	Township	Range	PM	UTMx	UTMy	Location Accuracy
922 S	1255 W	NE	SW	SW	18	9.0 S	56.0 W	S	611262.4	4346552.5	GPS

Division: 2 District: 67

County: LINCOLN

Designated Basin: UPPER BIG SANDY Management District: UPPER BIG SANDY

Construction Information

Surface Elevation (ft): 5372
Well Depth (ft): 26

Depth to Base of Grout (ft):

Depth to Top of Perforated Casing (ft): Depth to Bottom of Perforated Casing (ft):

Source Aquifer(s): ALLUVIAL

Well Measurement Summary

Start Date: 03/08/2000 End Date: 03/01/2024

Number of Measurements: 26

Date	Depth to Water Feet Below Land Surface	Elevation of Water (ft)	Change From Previous Measure (ft)
03/01/2024	12.22	5359.78	2.42
03/24/2023	14.64	5357.36	-0.89
03/25/2022	13.75	5358.25	0.01
04/05/2021	13.76	5358.24	-0.90
03/26/2020	12.86	5359.14	0.89
03/29/2019	13.75	5358.25	-0.62
03/23/2018	13.13	5358.87	-0.63
03/23/2017	12.50	5359.50	-0.99
04/01/2016	11.51	5360.49	1.60
03/31/2015	13.11	5358.89	-0.16





Well Name: CHRISTOPHER #4

Permit Number: SC00905618CCB

WDID: USGS Site ID:

Data Source: DWR Applicant/Contact: TOWN OF LIMON

Physical Location

Dist N/S	Dist E/W	Q10	Q40	Q160	Sec	Township	Range	PM	UTMx	UTMy	Location Accuracy
3870 N	305 W	NW	NW	SW	18	9.0 S	56.0 W	S	610969.0	4346690.0	GPS

Division: 2 District: 67
County: LINCOLN

Designated Basin: UPPER BIG SANDY Management District: UPPER BIG SANDY

Construction Information

Surface Elevation (ft): 5370
Well Depth (ft): 26

Depth to Base of Grout (ft):

Depth to Top of Perforated Casing (ft): Depth to Bottom of Perforated Casing (ft):

Source Aquifer(s): ALLUVIAL

Well Measurement Summary

Start Date: 03/08/2000 End Date: 03/01/2024

Number of Measurements: 26

Date	Depth to Water Feet Below Land Surface	Elevation of Water (ft)	Change From Previous Measure (ft)
03/01/2024	11.92	5358.08	2.48
03/24/2023	14.40	5355.60	-0.88
03/25/2022	13.52	5356.48	-0.02
04/05/2021	13.50	5356.50	-1.08
03/26/2020	12.42	5357.58	0.88
03/29/2019	13.30	5356.70	-0.72
03/23/2018	12.58	5357.42	-0.76
03/23/2017	11.82	5358.18	-0.64
04/01/2016	11.18	5358.82	1.29
03/31/2015	12.47	5357.53	-0.01





Well Name: FRASIER FARMS

Permit Number: 21896-FP Location Number: SC00905706DA

WDID: USGS Site ID:

Data Source: DWR Applicant/Contact: TOWN OF LIMON

Physical Location

Dist N/S	Dist E/W	Q10	Q40	Q160	Sec	Township	Range	PM	UTMx	UTMy	Location Accuracy
3102 N	80 E		NE	SE	6	9.0 S	57.0 W	S	602758.4	4350014.5	GPS

Division: 2 District: 67
County: ELBERT

Designated Basin: UPPER BIG SANDY Management District: UPPER BIG SANDY

Construction Information

Surface Elevation (ft): 5490

Well Depth (ft): 58

Depth to Base of Grout (ft): 10

Depth to Top of Perforated Casing (ft): 38

Depth to Bottom of Perforated Casing (ft): 58

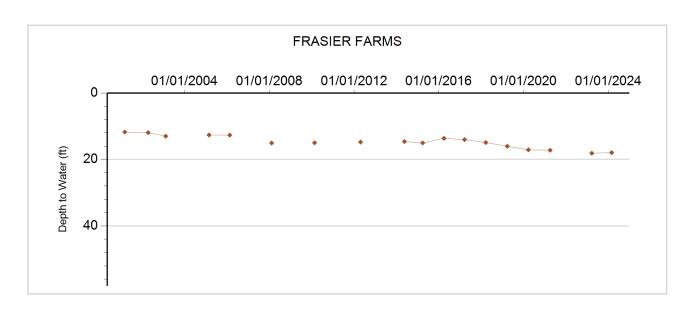
Source Aquifer(s): ALLUVIAL

Well Measurement Summary

Start Date: 03/09/2001 End Date: 03/01/2024

Number of Measurements: 24

Date	Depth to Water Feet Below Land Surface	Elevation of Water (ft)	Change From Previous Measure (ft)
03/01/2024	17.94	5472.06	0.18
03/24/2023	18.12	5471.88	
03/25/2022			
04/05/2021	17.22	5472.78	-0.13
03/26/2020	17.09	5472.91	-1.08
03/29/2019	16.01	5473.99	-1.11
03/23/2018	14.90	5475.10	-0.88
03/22/2017	14.02	5475.98	-0.39
04/01/2016	13.63	5476.37	1.40
03/31/2015	15.03	5474.97	-0.43





Well Name: JOHN CRAIG
Permit Number: 35186-MH

WDID: USGS Site ID:

Data Source: DWR Applicant/Contact: UPPER BIG SANDY GWMD

Physical Location

Dist N/S	Dist E/W	Q10	Q40	Q160	Sec	Township	Range	PM	UTMx	UTMy	Location Accuracy
174 S	2693 W	SW	SW	SE	26	9.0 S	56.0 W	S	618194.4	4343186.4	GPS

Division: 2 District: 67
County: LINCOLN

Designated Basin: UPPER BIG SANDY Management District: UPPER BIG SANDY

Construction Information

Surface Elevation (ft): 5280
Well Depth (ft): 40

Depth to Base of Grout (ft):

Depth to Top of Perforated Casing (ft): 20
Depth to Bottom of Perforated Casing (ft): 30

Source Aquifer(s): ALLUVIAL

Well Measurement Summary

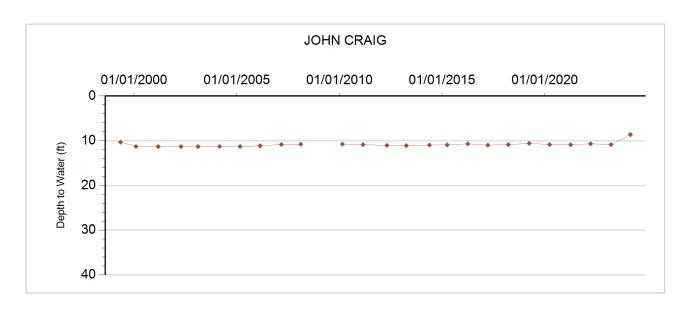
Start Date: 05/06/1999 End Date: 03/01/2024

Number of Measurements: 26

Ten Most Recent Readings

Location Number: SC00905626DCC

Date	Depth to Water Feet Below Land Surface	Elevation of Water (ft)	Change From Previous Measure (ft)
03/01/2024	8.61	5271.39	2.24
03/24/2023	10.85	5269.15	-0.17
03/25/2022	10.68	5269.32	0.19
04/05/2021	10.87	5269.13	-0.03
03/26/2020	10.84	5269.16	-0.26
03/29/2019	10.58	5269.42	0.28
03/23/2018	10.86	5269.14	0.11
03/23/2017	10.97	5269.03	-0.28
04/01/2016	10.69	5269.31	0.22
03/31/2015	10.91	5269.09	0.04





Well Name: WESTFALL MH

Permit Number: 159373- Location Number: SC00905713DAD

WDID: USGS Site ID:

Data Source: DWR Applicant/Contact: UPPER BIG SANDY GWMD

Physical Location

Dist N/S	Dist E/W	Q10	Q40	Q160	Sec	Township	Range	PM	UTMx	UTMy	Location Accuracy
3810 N	18 E	SE	NE	SE	13	9.0 S	57.0 W	S	610870.0	4346710.0	GPS

Division: 2 District: 67
County: ELBERT

Designated Basin: UPPER BIG SANDY Management District: UPPER BIG SANDY

Construction Information

Surface Elevation (ft): 5371
Well Depth (ft): 38
Depth to Base of Grout (ft):

Depth to Top of Perforated Casing (ft): 18
Depth to Bottom of Perforated Casing (ft): 38

Source Aquifer(s): ALLUVIAL

Well Measurement Summary

Start Date: 03/08/2000 End Date: 03/01/2024

Number of Measurements: 24

Date	Depth to Water Feet Below Land Surface	Elevation of Water (ft)	Change From Previous Measure (ft)
03/01/2024	12.44	5358.56	2.39
03/24/2023	14.83	5356.17	-0.89
03/25/2022	13.94	5357.06	-0.01
04/05/2021	13.93	5357.07	-1.05
03/26/2020	12.88	5358.12	0.91
03/29/2019	13.79	5357.21	-0.78
03/23/2018	13.01	5357.99	-0.72
03/23/2017	12.29	5358.71	-0.55
04/01/2016	11.74	5359.26	1.22
03/31/2015	12.96	5358.04	-0.24

