



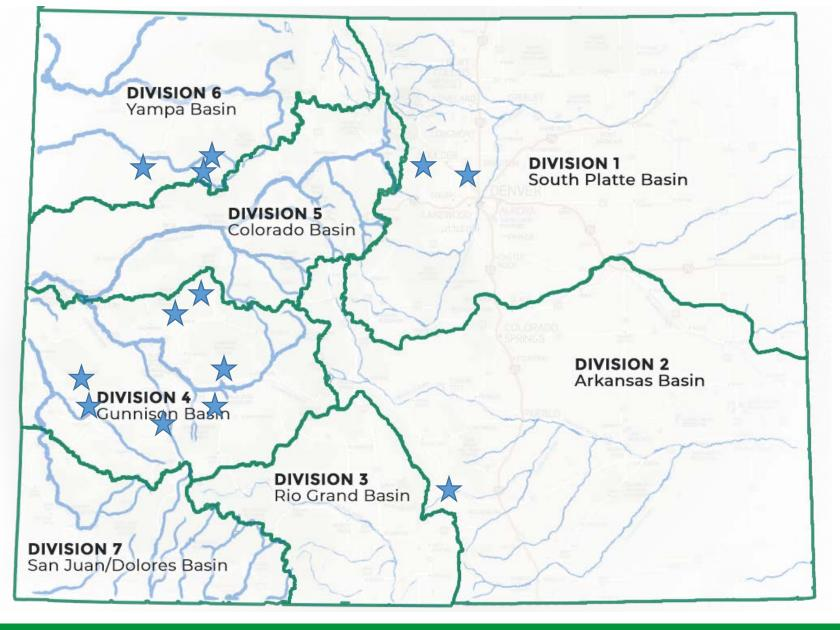


CPW's ISF Candidates

- Focus on high conservation and recreational value fish populations
- Leveraging local knowledge
- Continue to work with project partners (Larimer County, NPS, USFS)
- More transparency, advanced notice, vetting, and collaboration with water users.











Continuation of Past Recommendations 6 - White River Basin

- Continuation of a past effort targeting native trout (and important recreational fishery in the North and South Fork White River)
- Linkage between flows and algae









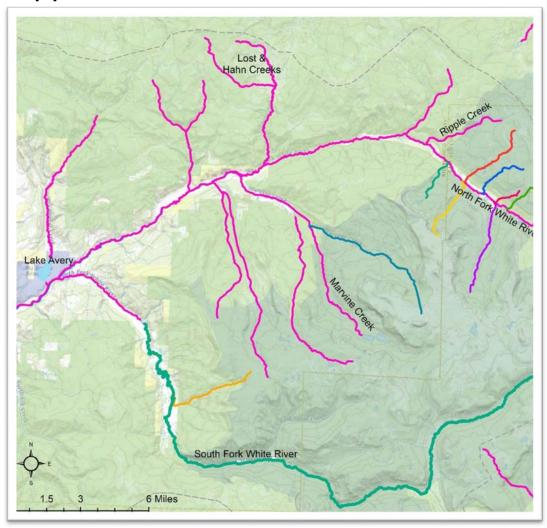
Recommendations in the Upper White River Basin

<u>2022:</u>

- North Fork White River tributaries (Postponed)
 - Mirror Creek
 - Bear Creek
 - Picket Pin Creek
 - Paradise Creek
 - Hauskins Creek
 - Lynx Creek
 - ❖ Big Fish Creek
- East Marvine Creek (Postponed)

2022 and beyond:

- South Fork White River (and tributaries)
 - Hill Creek



Decreed ISF Reaches shown in Pink





Continuation of Past Efforts 1 - South Platte Basin

Unnamed tributary to Duck Creek (a.k.a. Square Tops Creek)

Herman Gulch (possible enlargement)








Continuation of Past Efforts 4 - Gunnison Basin

In Partnership with Curecanti NRA/NPS:

- Pine Creek (continue to refine)
- Curecanti Creek (potential enlargement)





Continuation of Past Efforts *and New* 4 - Gunnison Basin

Cow Creek near Billy Creek State Wildlife Area

Uncompangre River below Rigway Reservoir (Ridgway State Park)











Continuation of Past Efforts - Cow Creek 2020 Updates

R2Cross Results

Date	Q measured	Winter Flow Recommendation	Summer Flow Recommendation
8/7/2019	90.7 cfs	Out of range	53 cfs
9/11/2019	3.5 cfs	7.4 cfs	Out of range
8/6/2020	5.7 cfs	8.1 cfs	Out of range
8/6/2020	6.0 cfs	5.5 cfs	Out of range
Biological Flow Recommendation:		7.2 cfs	52 cfs

^{*}Preliminary Results Subject to Change in Final Recommendation to CWCB Board









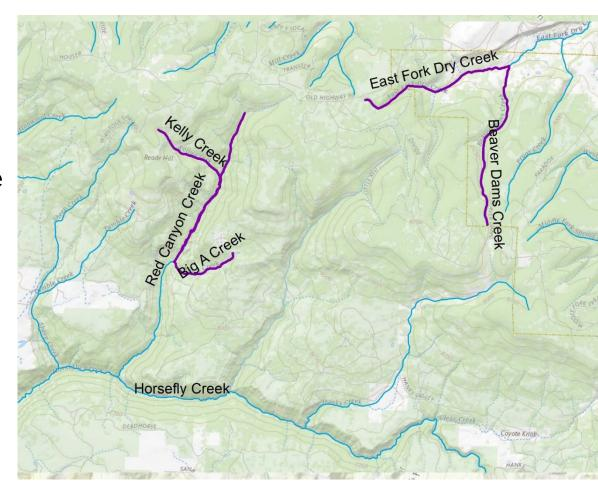
New Native Species Efforts 4 - Gunnison Basin

North Fork of the Gunnison

- West Hubbard, Middle Hubbard, and Main Hubbard Creeks
- Cunningham Creek (possible enlargement) & Sink Creek

Uncompahgre Plateau

- Beaver Ponds Creek & East Fork Dry Creek
- Red Canyon Creek, Kelly Creek, Big A Creek





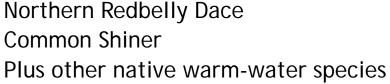
New Native Species Efforts

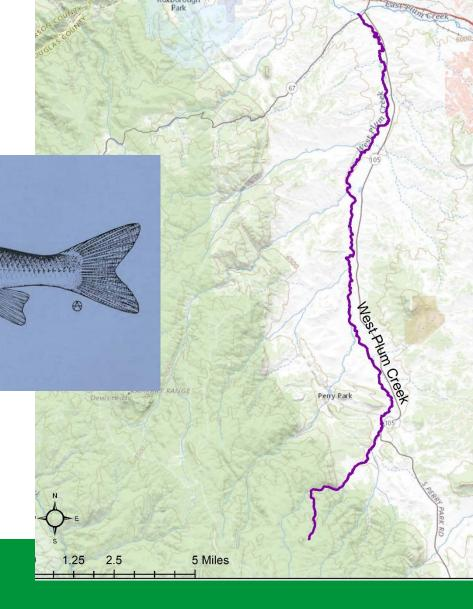
1 - South Platte Basin

West Plum Creek (Multiple Segments) & Garber Creek

Important transitional fishery











New Native Species Efforts 2 - Arkansas Basin

