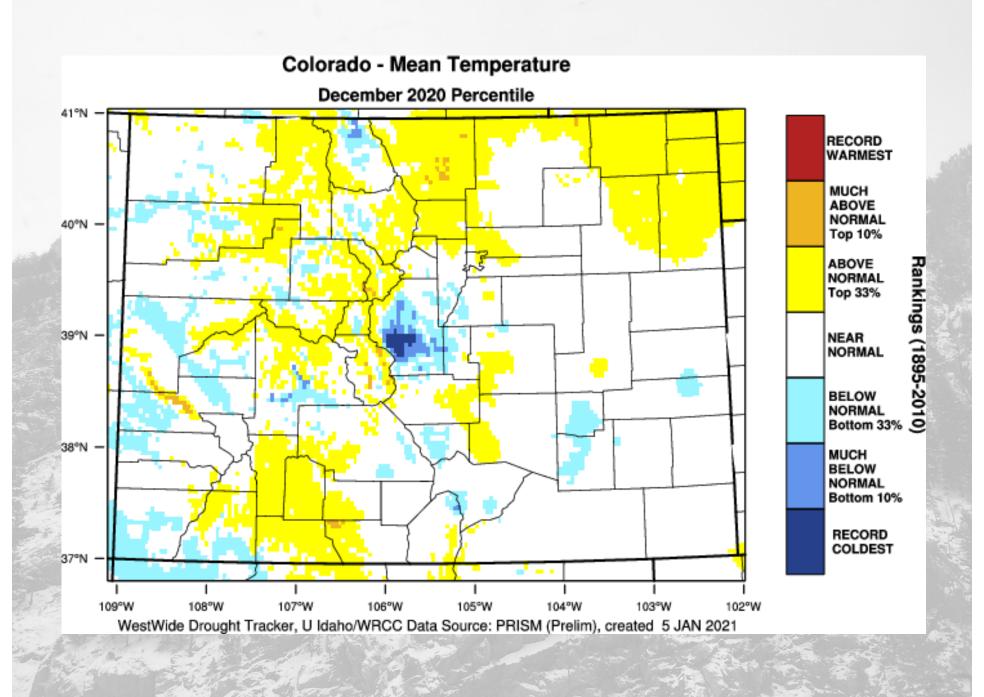


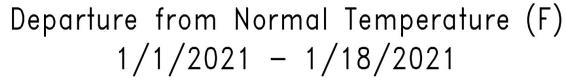
CLIMATE CIMATE COLORADO CENTER COLORADO CIMATE COLORADO CIMATE COLORADO COL

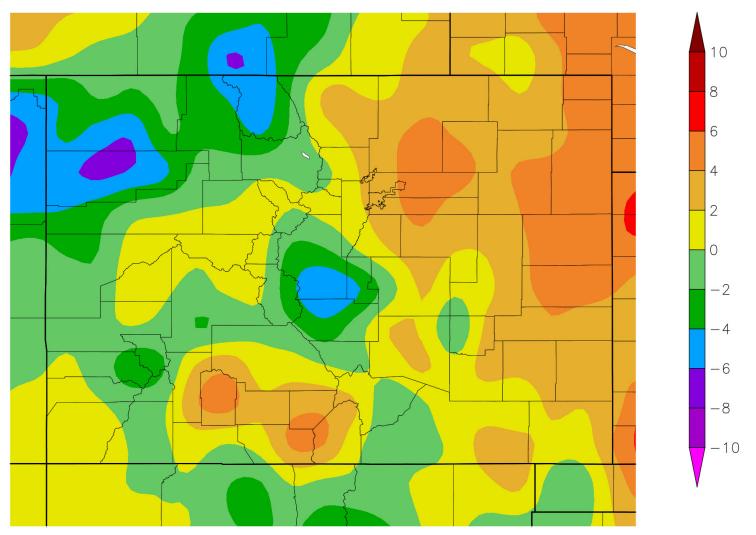


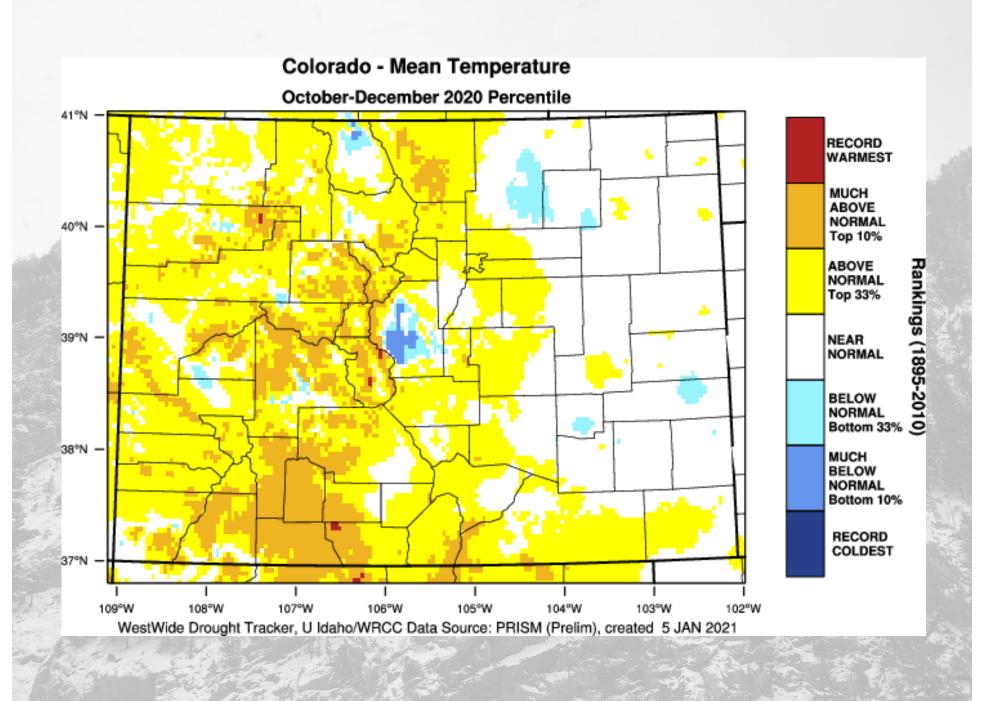
Peter Goble Colorado Climate Center

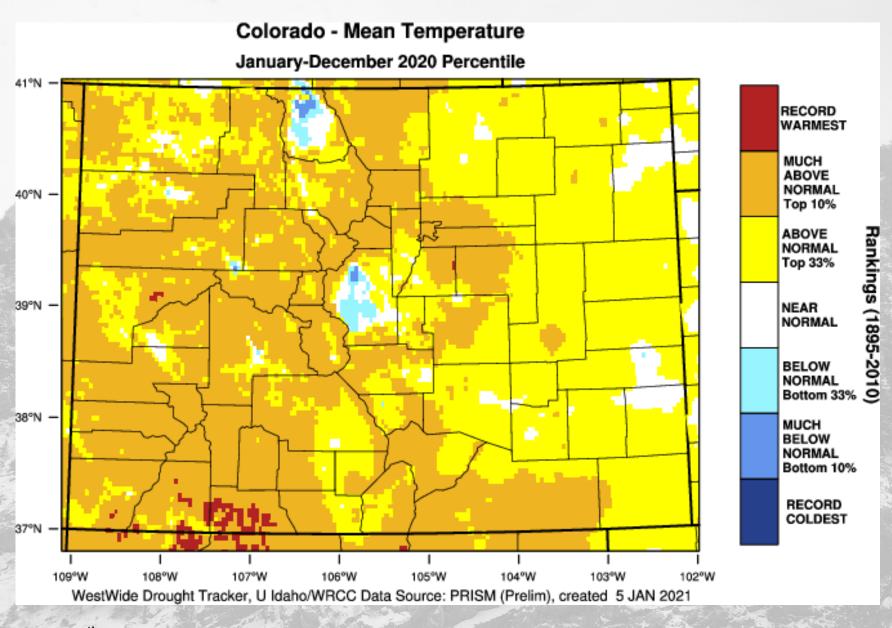
Presented to **Water Availability Task Force** January 21, 2021 Denver, CO



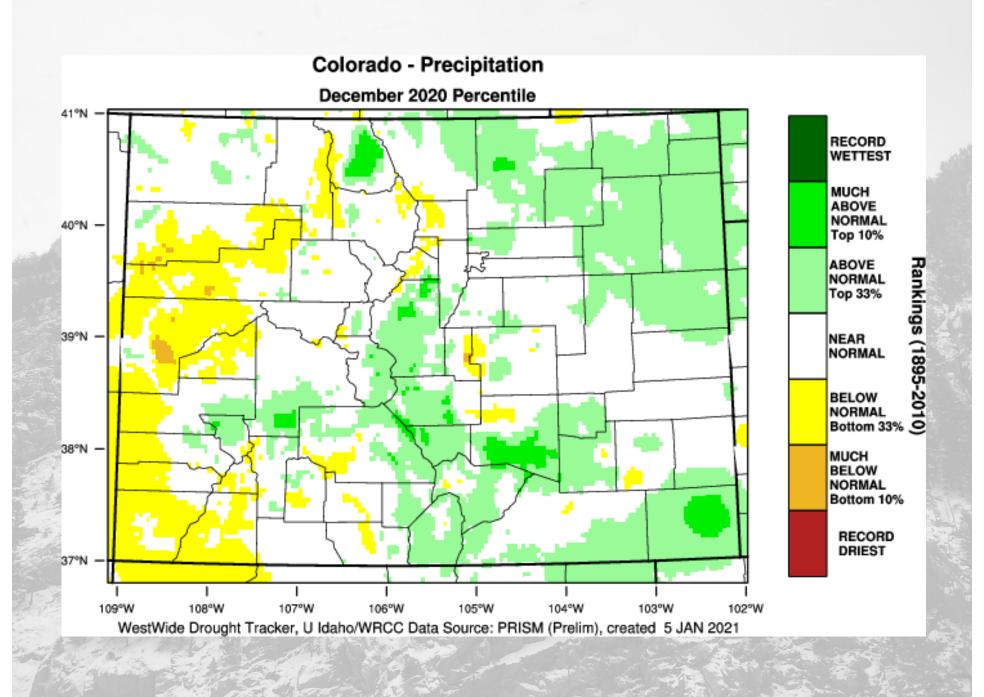


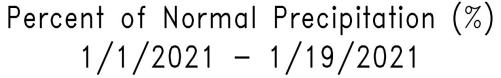


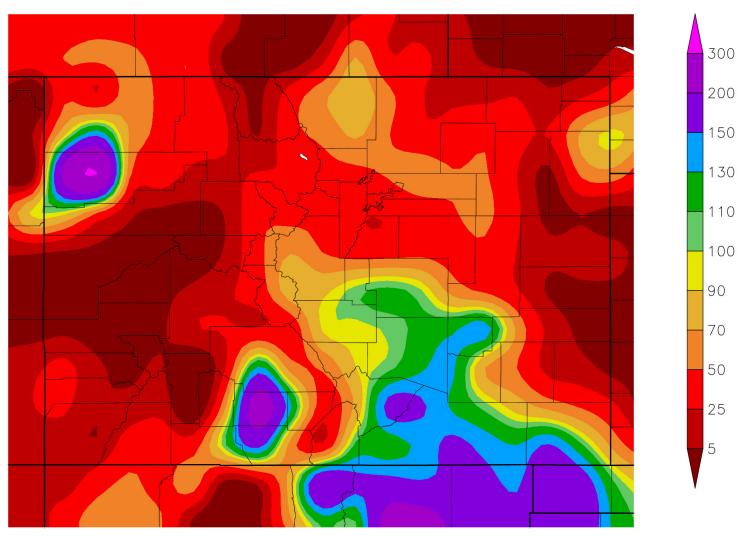


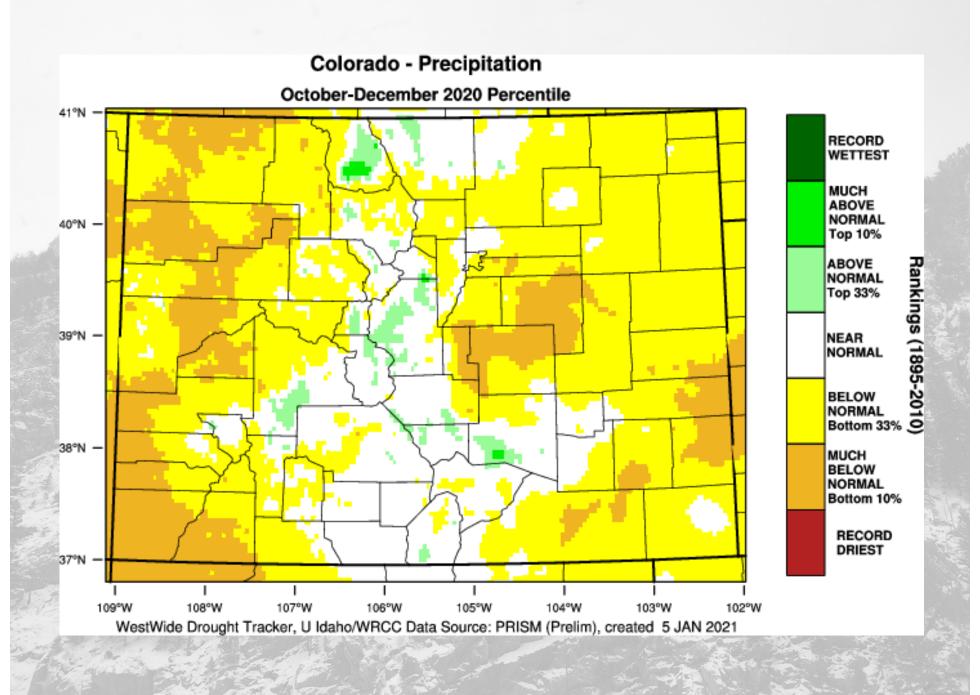


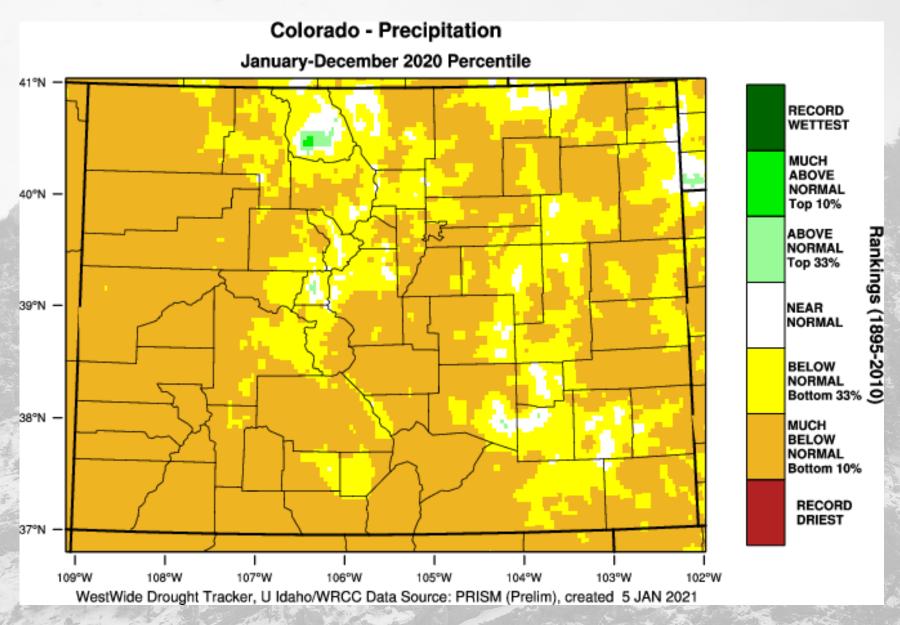
8th warmest year on record statewide 6 of our top eight years have occurred since 2010





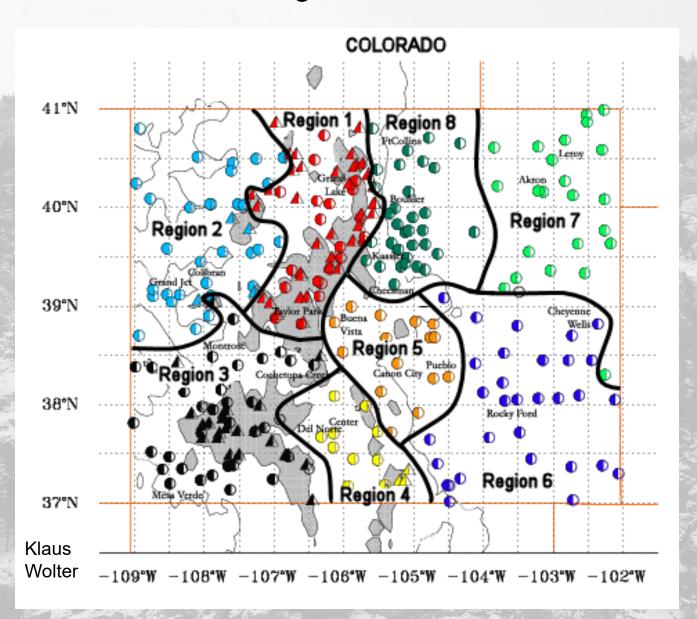


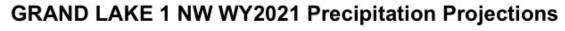


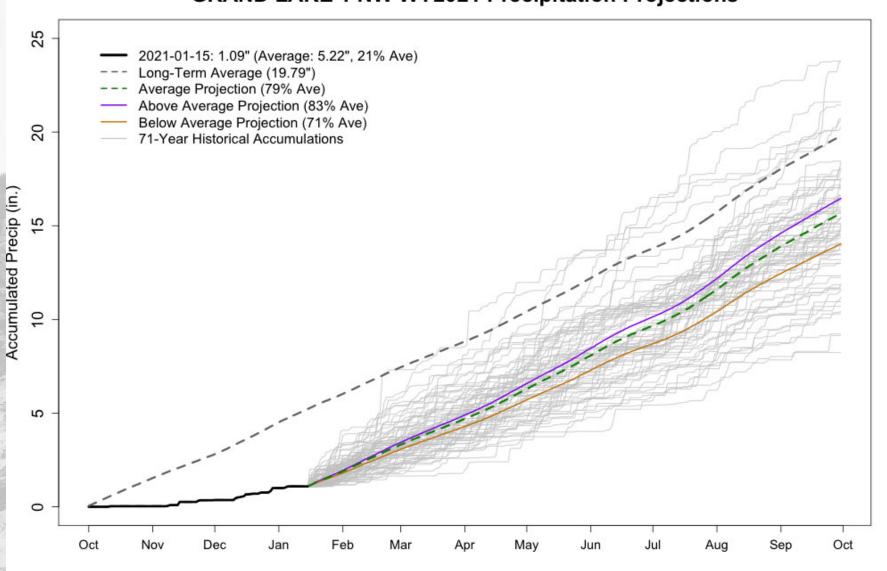


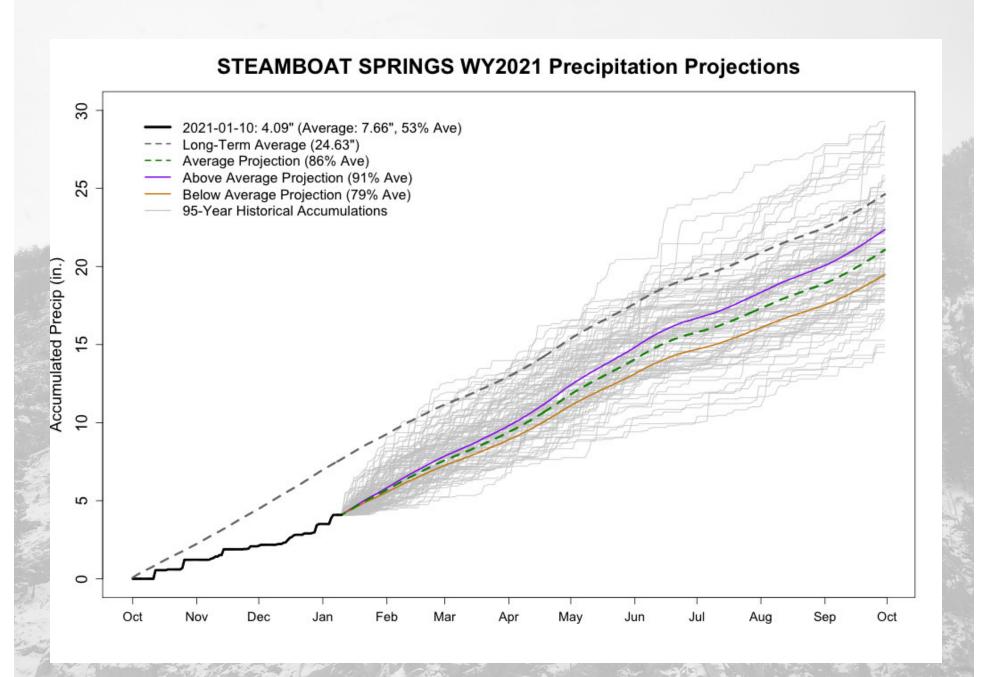
2nd driest calendar year on record

Climate divisions defined by Dr. Klaus Wolter of NOAA's Climate Diagnostic Center in Boulder, CO

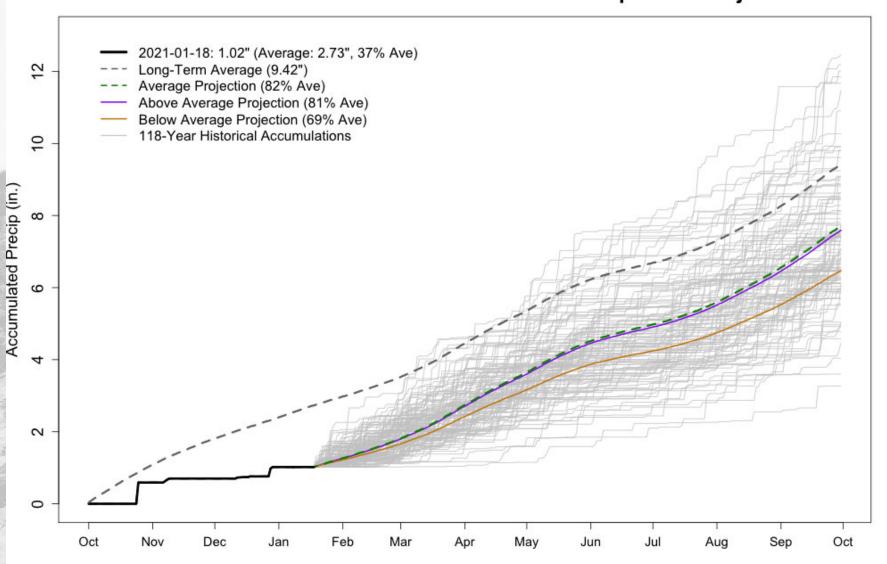




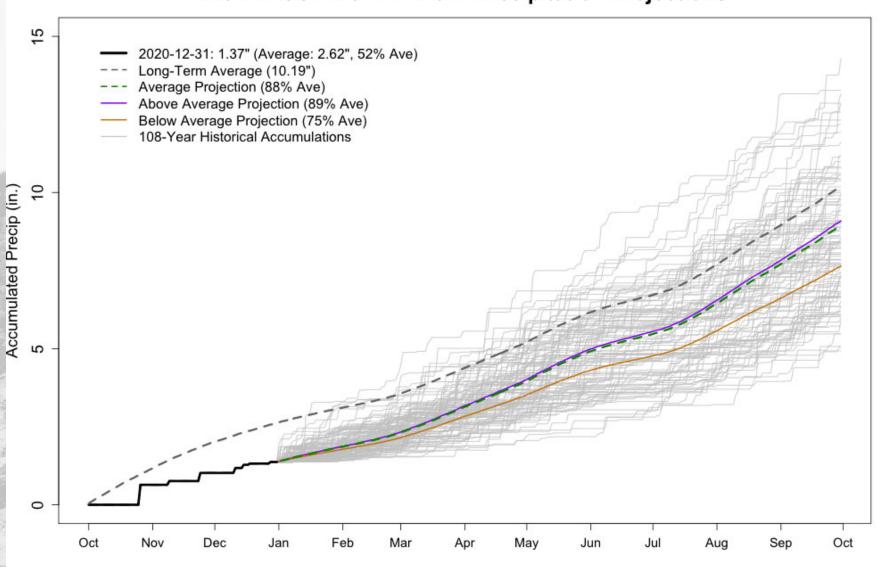




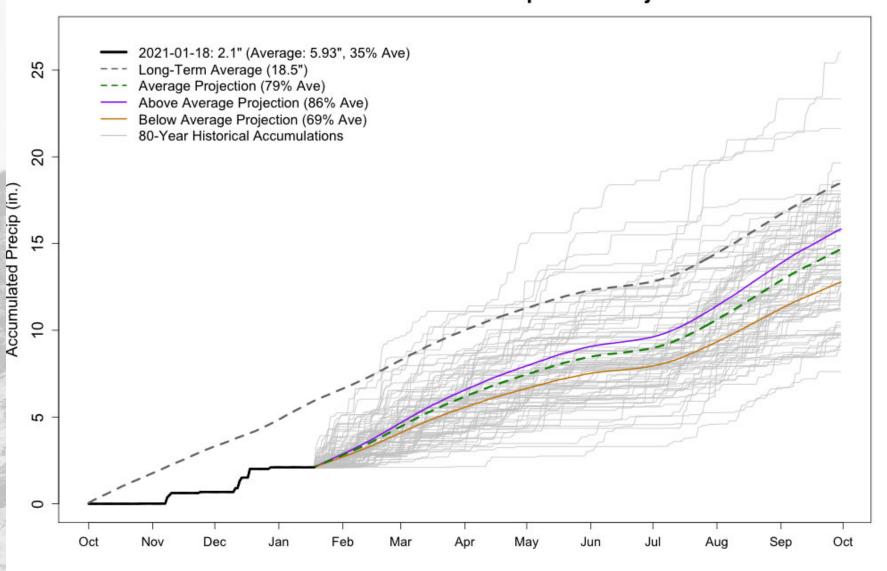


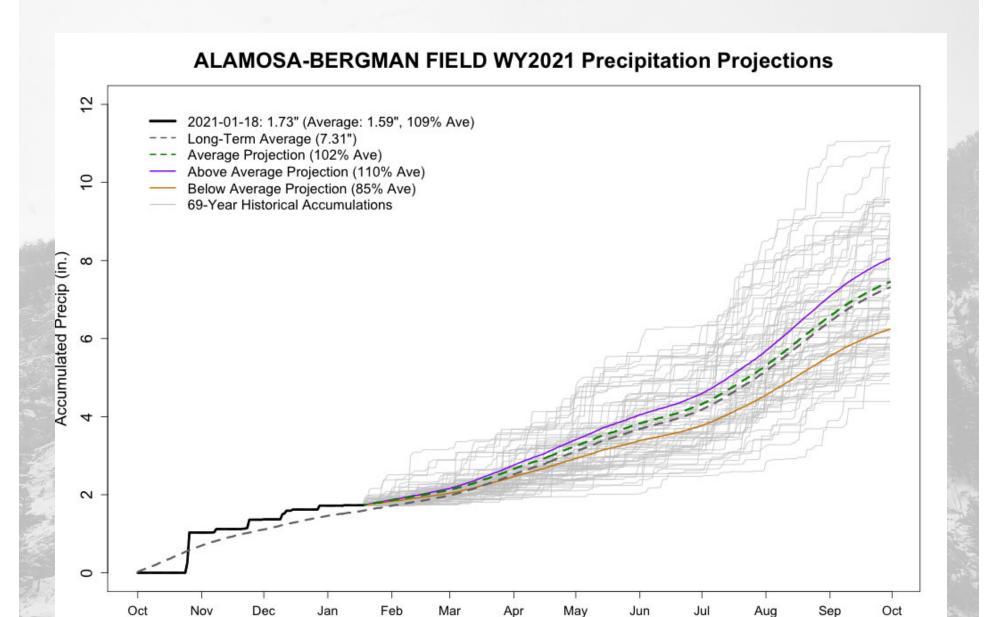




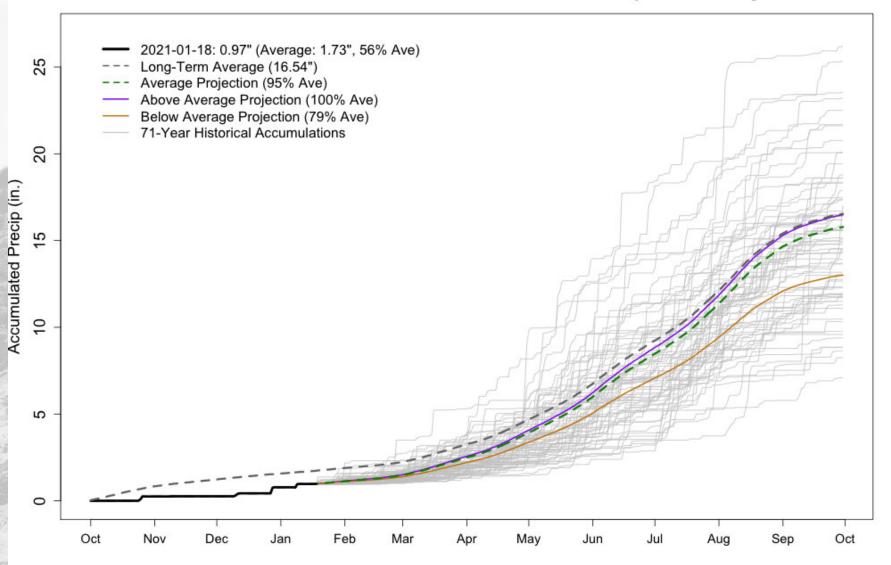


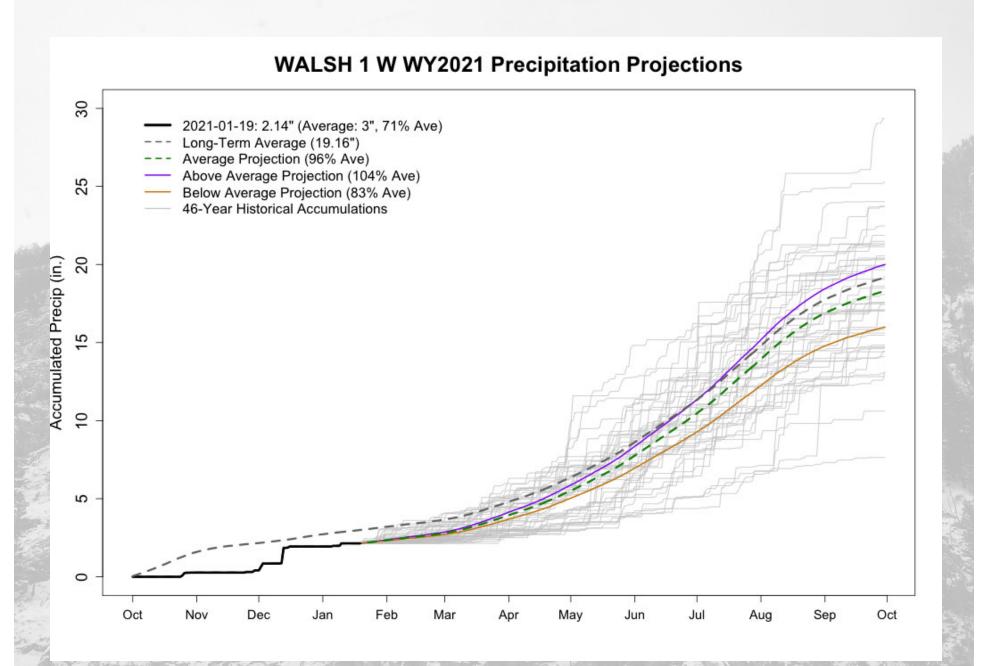




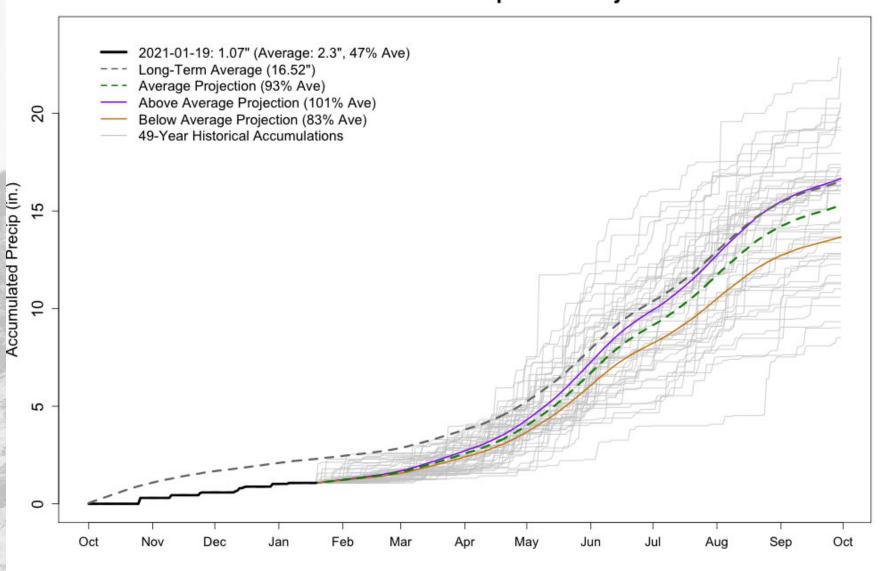


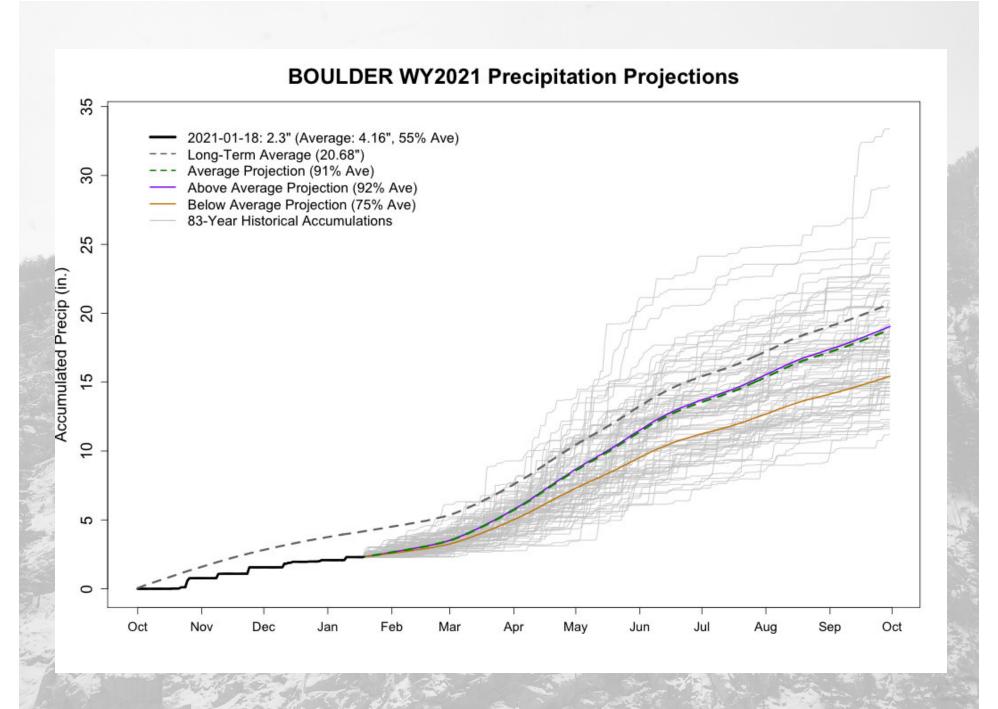


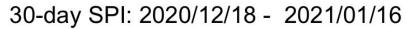


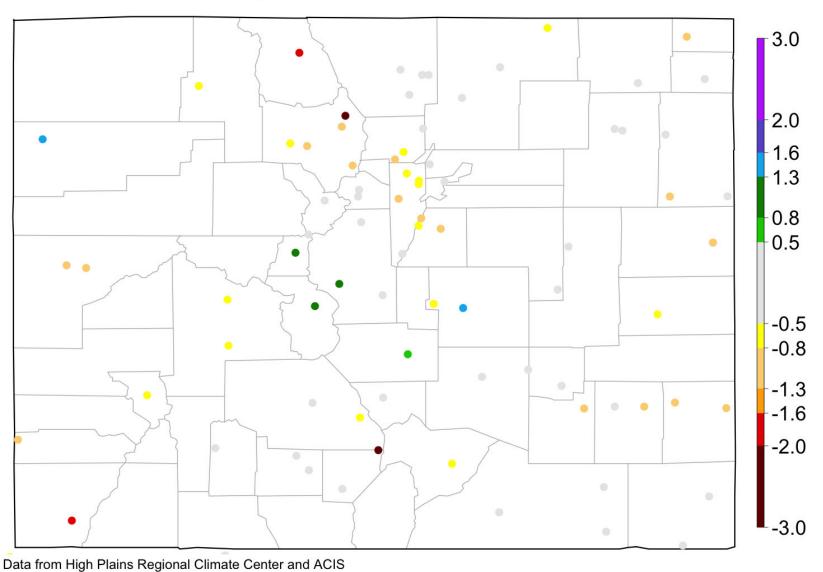


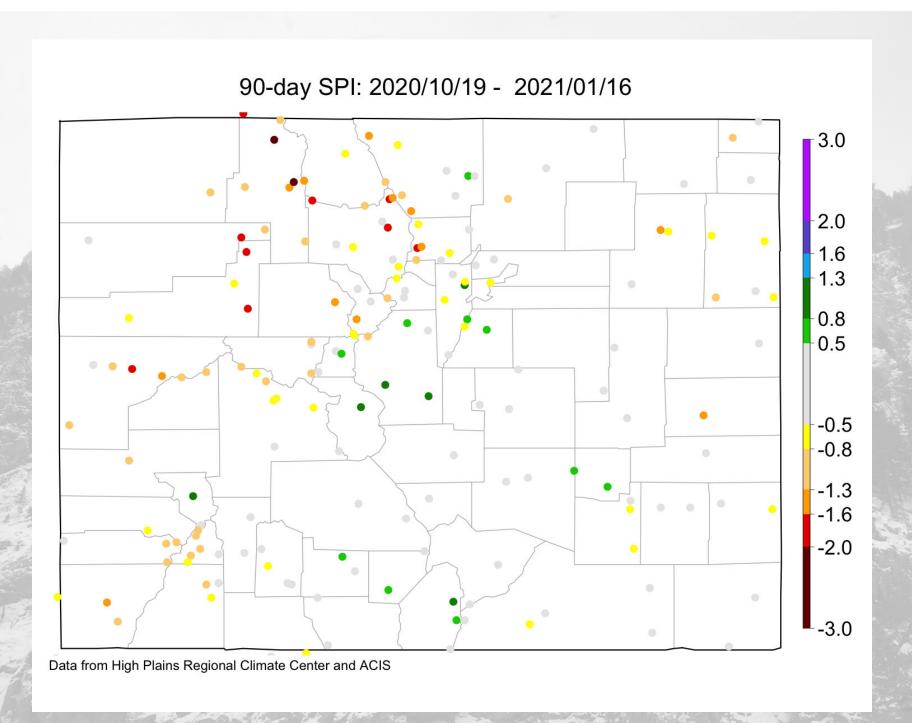


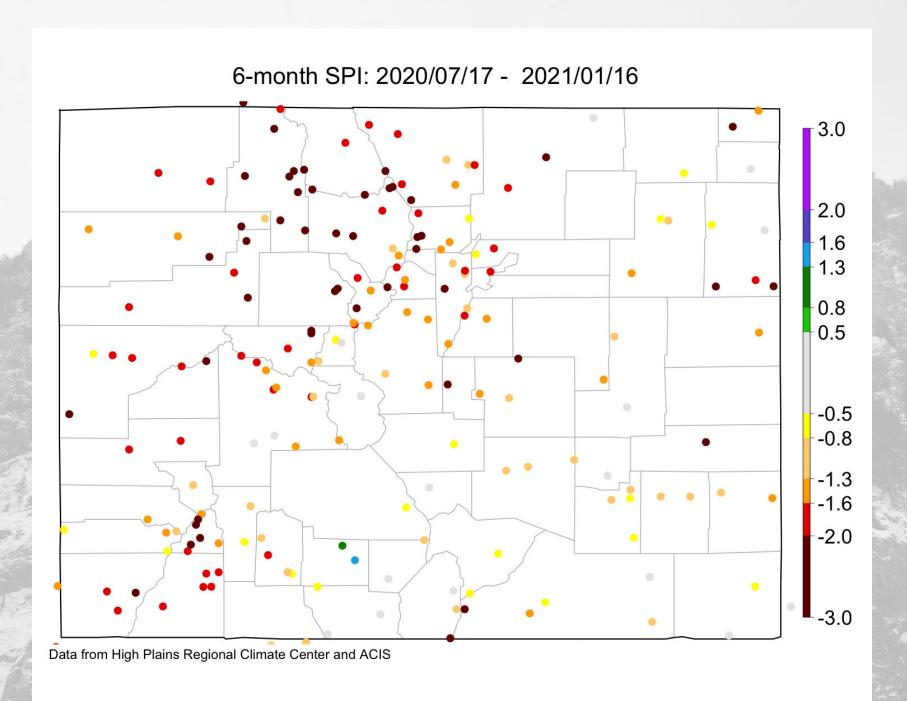


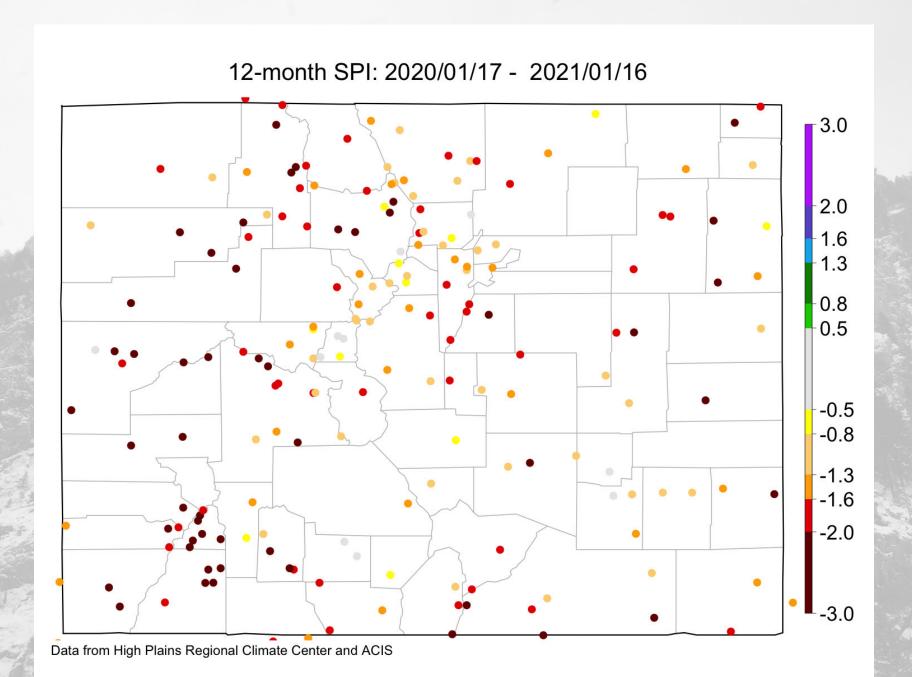






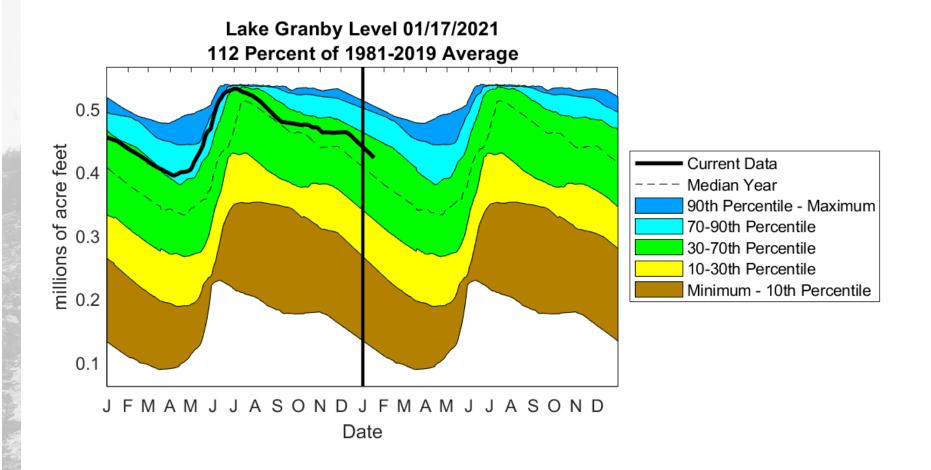


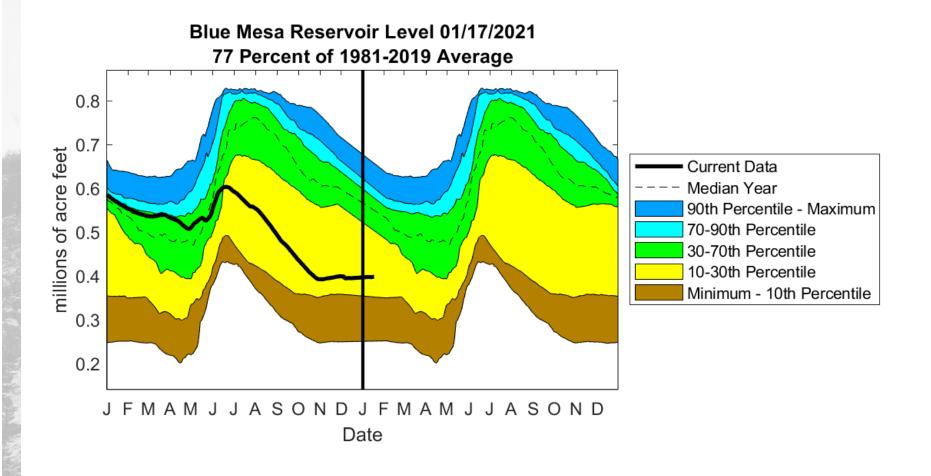


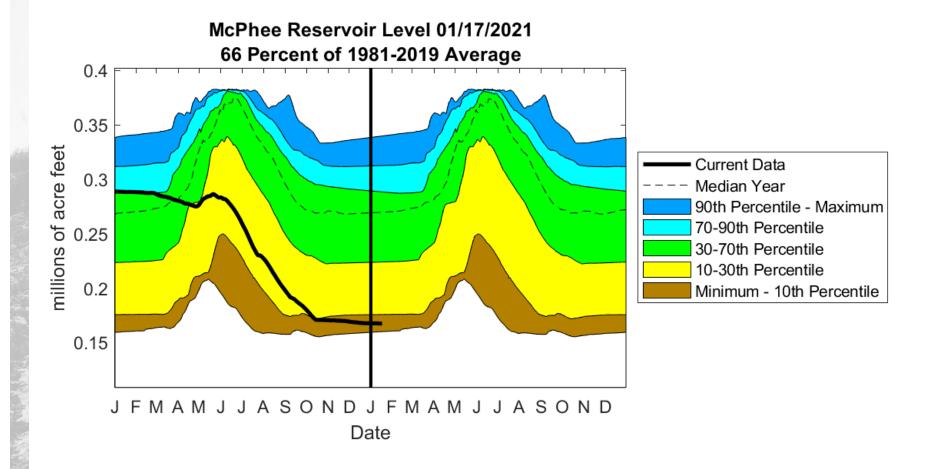


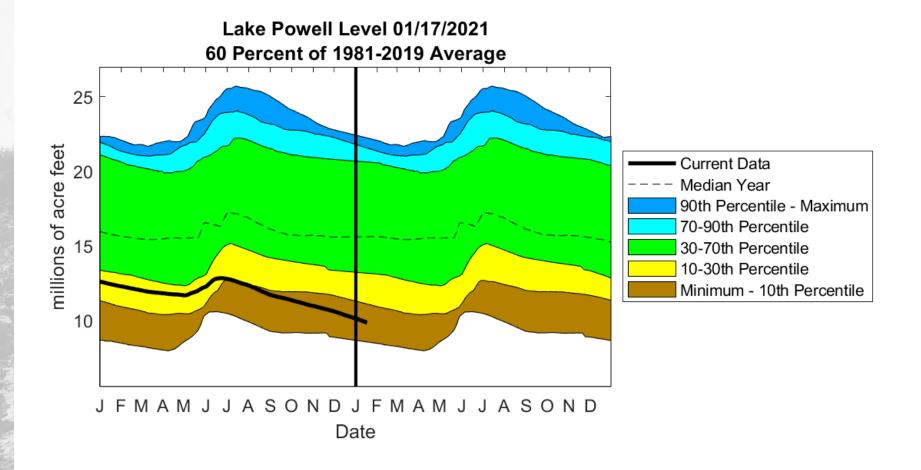
Reservoir and Soils Update



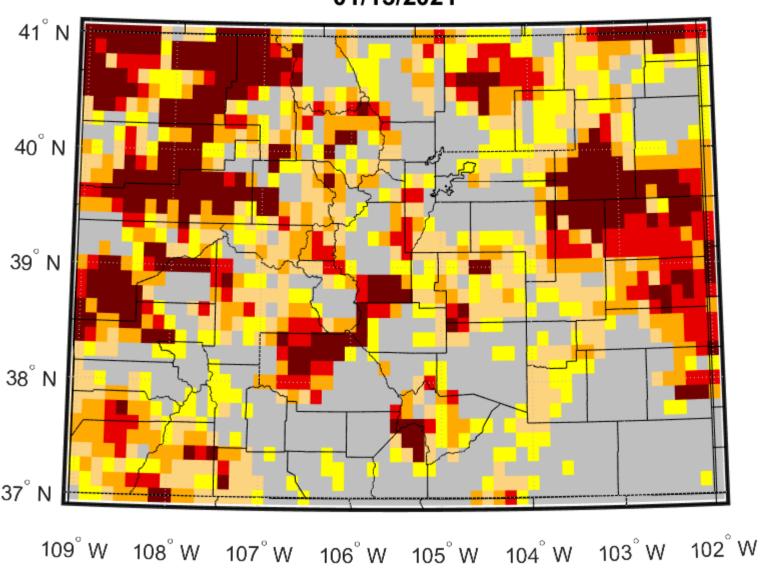




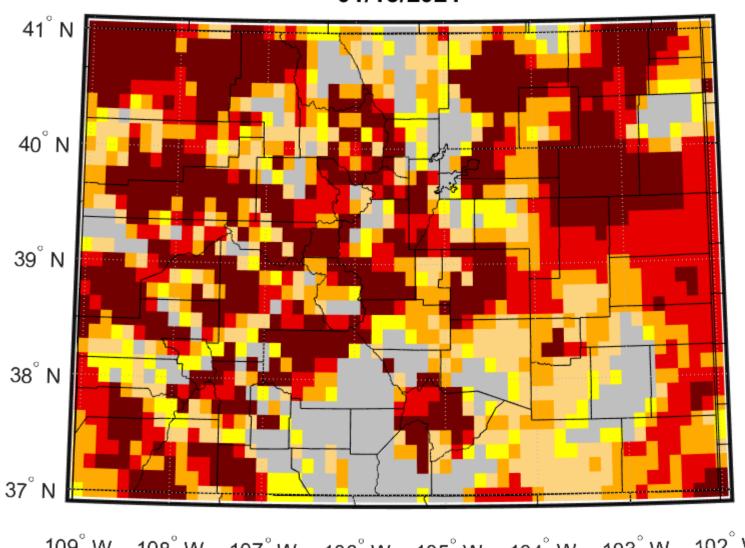






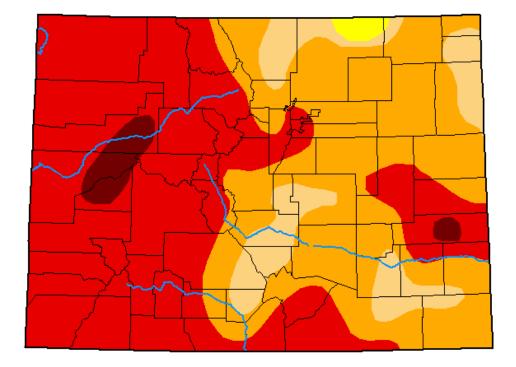






108° W 107° W 106° W 105° W 104° W 103° W 102° W 109° W

U.S. Drought Monitor Colorado



September 29, 2020

(Released Thursday, Oct. 1, 2020) Valid 8 a.m. EDT

Drought Conditions (Percent Area)

	None	D0-D4	D1-D4	D2-D4	D3-D4	D4
Current	0.00	100.00	99.29	89.35	52.88	2.64
Last Week 09-22-2020	0.00	100.00	98.61	87.77	50.10	0.38
3 Month's Ago 06-30-2020	15.67	84.33	67.96	56.23	34.07	1.37
Start of Calendar Year 12-31-2019	31.72	68.28	51.19	20.11	0.00	0.00
Start of Water Year 10-01-2019	30.14	69.86	27.53	0.00	0.00	0.00
One Year Ago 10-01-2019	30.14	69.86	27.53	0.00	0.00	0.00

Intensity:

None D2 Severe Drought
D0 Abnormally Dry D3 Extreme Drought
D1 Moderate Drought
D4 Exceptional Drought

The Drought Monitor focuses on broad-scale conditions.

Local conditions may vary. For more information on the

Drought Monitor, go to https://droughtmonitor.unl.edu/About.aspx

Author:

Brad Rippey

U.S. Department of Agriculture









droughtmonitor.unl.edu

U.S. Drought Monitor Colorado

January 12, 2021

(Released Thursday, Jan. 14, 2021) Valid 7 a.m. EST

Drought Conditions (Percent Area)

	None	D0-D4	D1-D4	D2-D4	D3-D4	D4
Current	0.00	100.00	100.00	91.03	73.63	27.59
Last Week 01-05-2021	0.00	100.00	100.00	93.73	76.17	27.60
3 Month's Ago 10-13-2020	0.00	100.00	100.00	97.23	59.23	16.72
Start of Calendar Year 12-29-2020	0.00	100.00	100.00	93.73	76.17	27.60
Start of Water Year 09-29-2020	0.00	100.00	99.29	89.35	52.88	2.64
One Year Ago 01-14-2020	31.72	68.28	51.19	13.84	0.00	0.00

Intensity:

None D2 Severe Drought
D0 Abnormally Dry D3 Extreme Drought
D1 Moderate Drought
D4 Exceptional Drought

The Drought Monitor focuses on broad-scale conditions.

Local conditions may vary. For more information on the

Drought Monitor, go to https://droughtmonitor.unl.edu/About.aspx

Author:

Deborah Bathke National Drought Mitigation Center

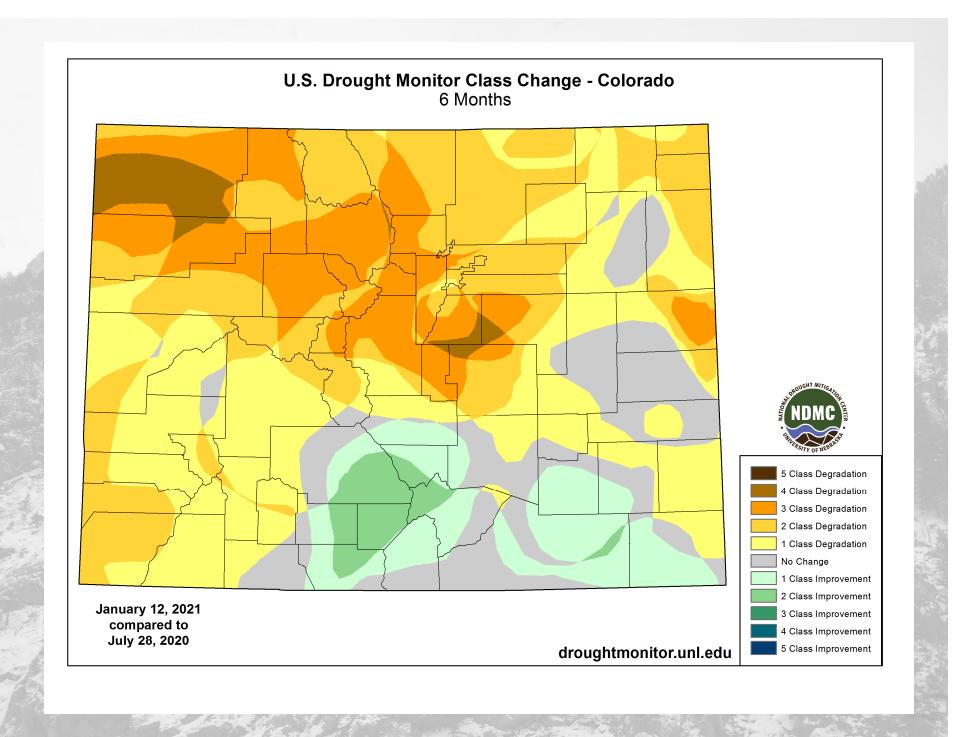




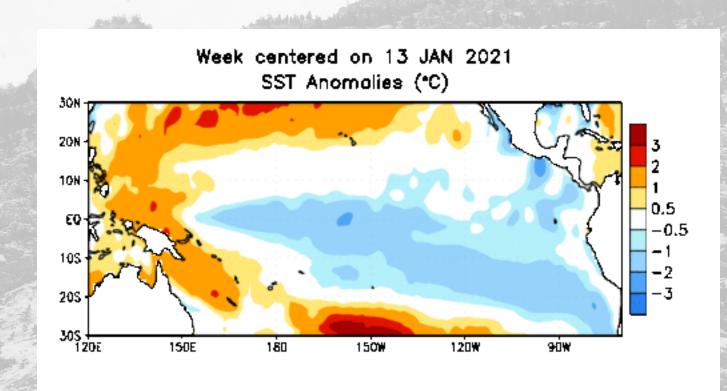




droughtmonitor.unl.edu



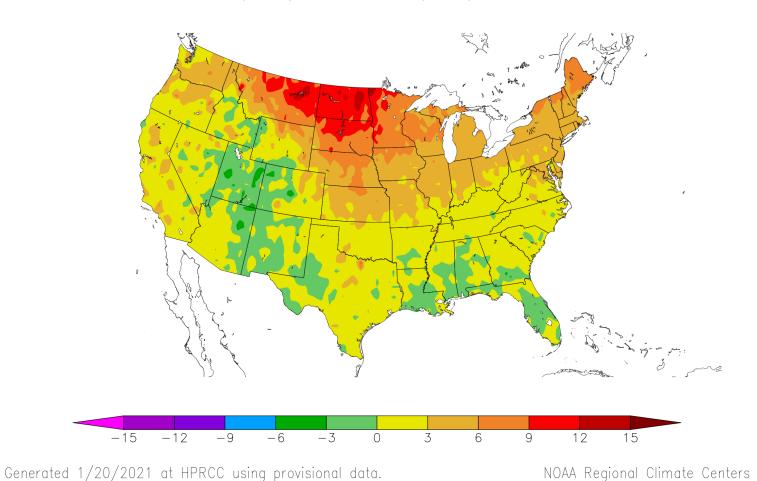
Current Sea Surface Temperature Pattern



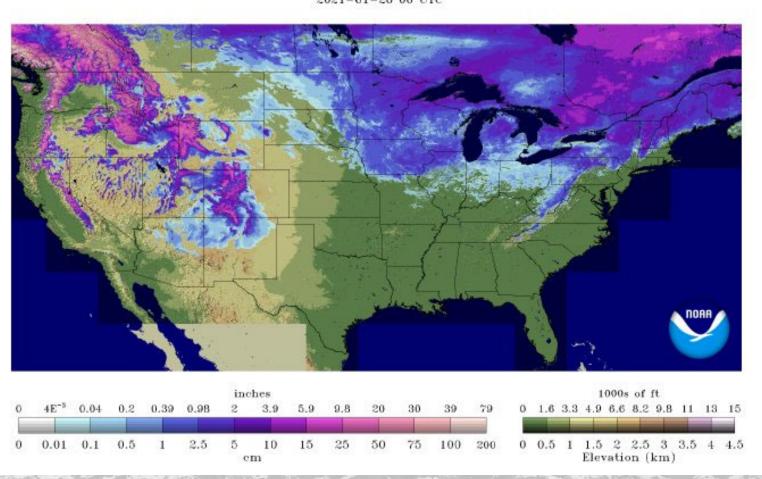
- La Niña in effect
- Winter not behaving like a La Niña
- Signal Waning

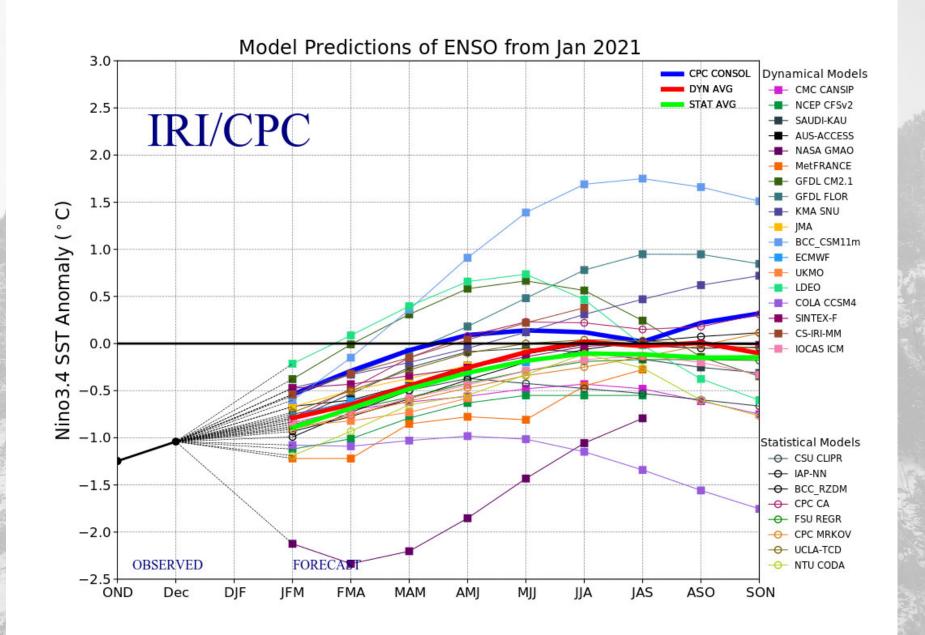
La Niña? Are You Sure?

Departure from Normal Temperature (F) 11/21/2020 - 1/19/2021



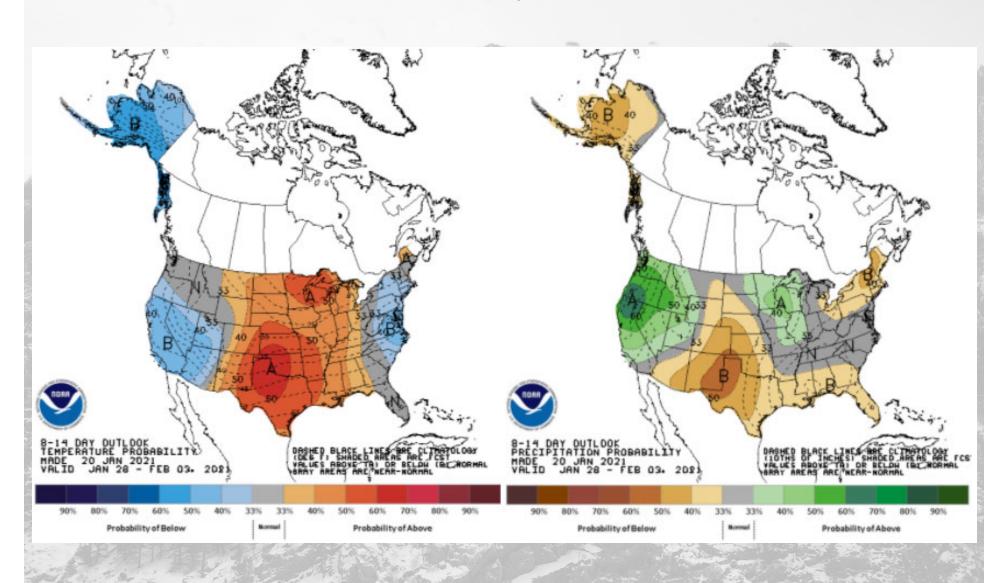
Snow Water Equivalent



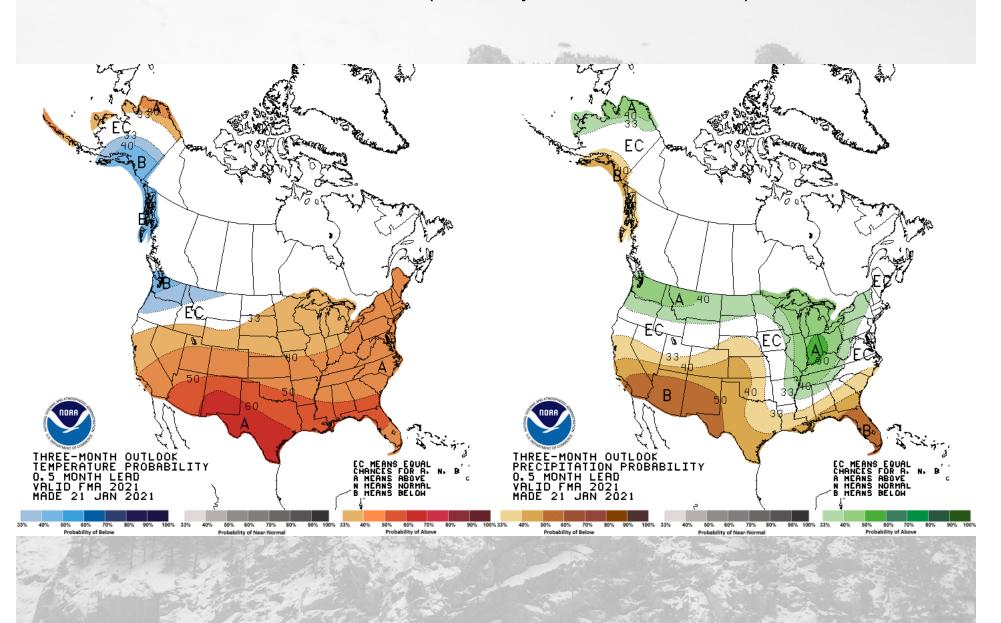


0.00 0.01 0.10 0.25 0.50 0.75 1.00 1.50 2.00 2.50 3.00 3.50 4.00 5.00 6.00 8.00 10.00 precipitation (inches)

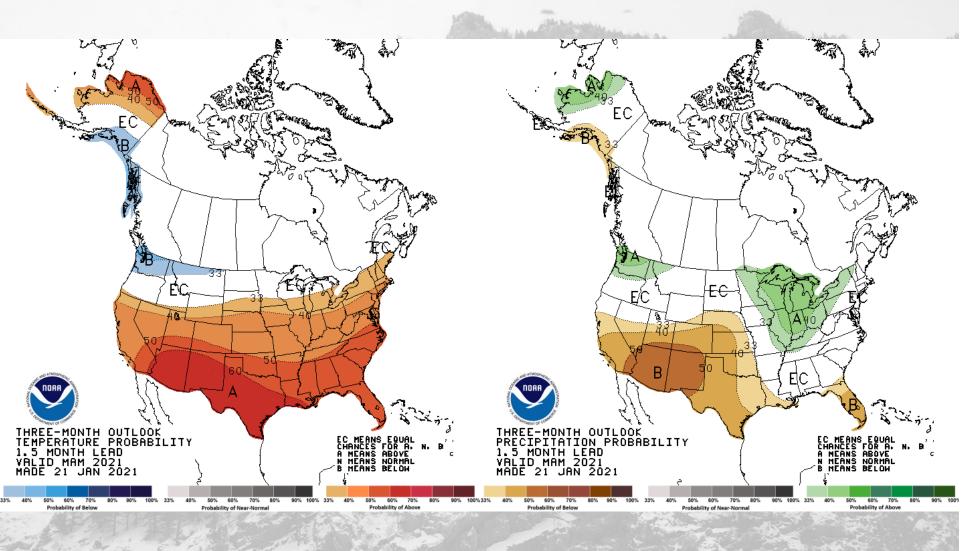
8-14 Day Outlook

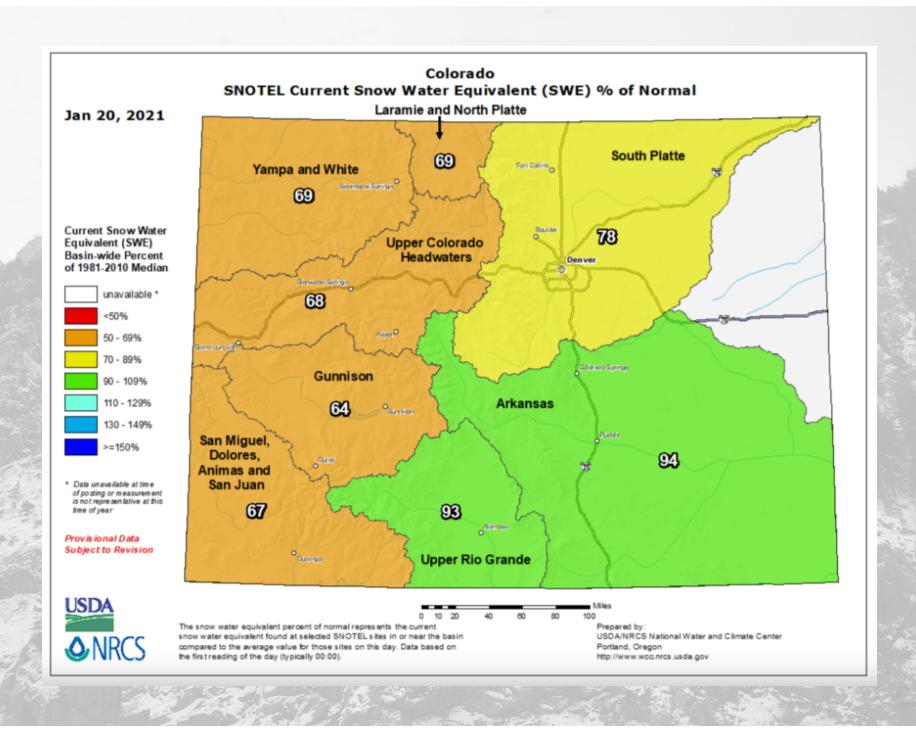


FMA Outlook (warm/dry favored to continue)

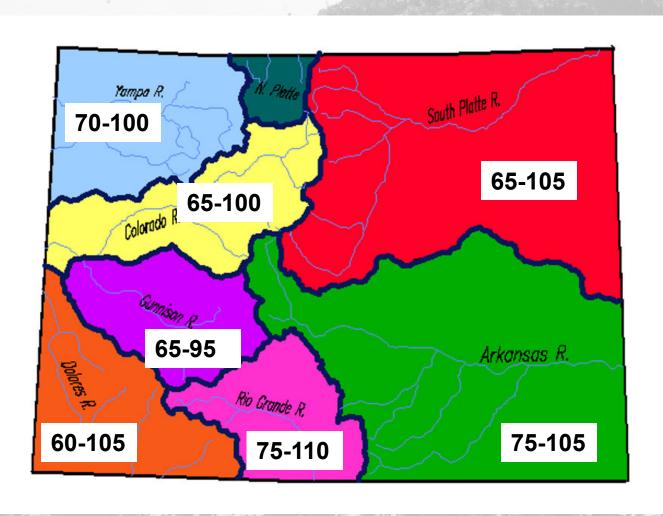


March-May Outlooks: La Niña springs aren't often wet





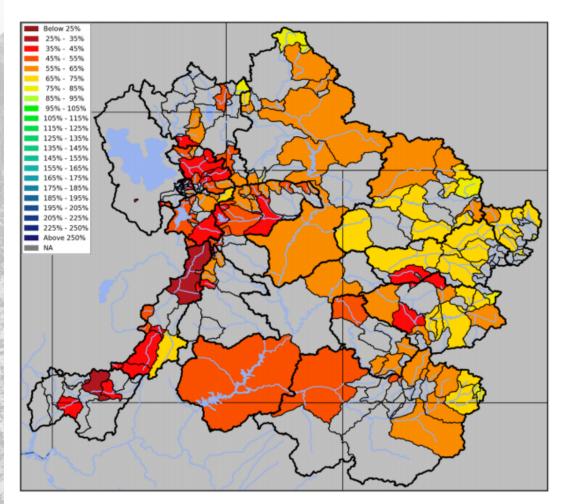
Peak Snowpack Projection 20-80th percentile range



- Snowpack likely to peak well below normal
- This does not cover the true range of variability
- More variability in southern basins
- The seasonal forecast leads us to expect numbers closer to the low end of the range

Colorado Basin River Forecast Center

Seasonal Water Supply Forecasts



Upper Colorado, Great, Virgin River Basins: Jan 2021 April-July forecast volumes as a percent of 1981-2010 average (50% exceedance probability forecast).

CBRFC favors additional streamflow reductions based on dry fall soils

Takeaways

- Colorado remains firmly in the clutches of drought.
 Impacts to this point have been largely agricultural and ecological, but the hydrologic impacts may be imminent
- December was fairly normal, but January has reverted to warm and dry. Current snowpack is well on the low end of normal with some immediate relief in sight for the southern Rockies
- We remain in a La Niña pattern, but this La Niña has not been typical. La Niña in winter is supposed to be a good thing for NW CO snowpack
- La Niña springs tend to lean dry, and rarely see a wet extreme
- We should be prepared for a low runoff year

Colorado Climate Center

Thanks, and let's keep in touch!

Peter Goble - <u>peter.goble@colostate.edu</u>

Russ Schumacher - russ.Schumacher@colostate.edu

Becky Bolinger - becky.bolinger@colostate.edu

Zach Schwalbe - zach.Schwalbe@colostate.edu

Viewing this, and previous WATF Briefings: http://climate.colostate.edu/ccc archive.html



