CPW Instream Flow Program Planning Workshop

January 30, 2019

Colorado Parks and Wildlife Proposals for 2019-2020



Katie Birch CPW ISF Program Specialist 303-291-7335 Katie.birch@state.co.us

2020 CPW Instream Flow Recommendations



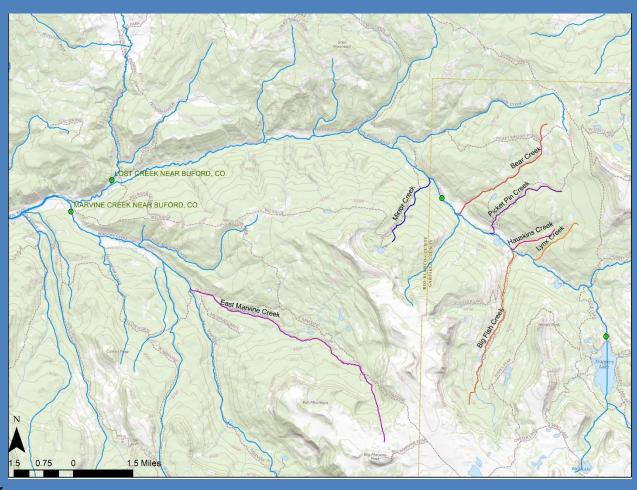
2020 ISF Quantification – Water Division 6

North Fork White River Basin:

- Bear Ck
- ❖ Big Fish Ck
- Hauskins Ck
- Lynx Ck
- Mirror Ck
- Picket Pin Ck

Marvine Creek Basin:

East Marvine Ck



Bear Creek (Headwaters to the conf. with North Fork White River)



Brook Trout Fishery

Date	Q measured	40%- 250%	Hydraulic Equation	Flow Meeting Two Criteria	Flow Meeting Three Criteria
8/1/2018	1.6 cfs	0.6 – 4 cfs	Manning's	1.1 cfs	3.2 cfs
8/1/2018	1.6 cfs	0.6 – 4 cfs	T&Z	1.2 cfs	1.8 cfs
Preliminary Flow Recommendation:			1.15 cfs	2.5 cfs	

Big Fish Creek (Headwaters to the conf. with North Fork White River)



Brook Trout, Rainbow Trout, and Mottled Sculpin Fishery

Date	Q measured	40%- 250%	Hydraulic Equation	Flow Meeting Two Criteria	Flow Meeting Three Criteria
7/11/2018	35.7 cfs	14.3 – 89.3 cfs	T&Z	5.6 cfs	15.2 cfs
7/11/2018	35.7 cfs	14.3 – 89.3 cfs	T&Z	3.3 cfs	4.2 cfs
Preliminary Flow Recommendation:			4.4 cfs	9.7 cfs	

Hauskins Creek (Headwaters to the conf. with North Fork White River)



Brook Trout and Colorado River Cutthroat Trout Fishery

Date	Q	40%-	Hydraulic	Flow	Flow Meeting
	measured	250	Equation	Meeting 2	3 Criteria
		%		Criteria	
7/11/17	2.27 cfs	0.9 –	Manning's	1.1 cfs	4.2 cfs
		5.7			
		cfs			
7/11/18	0.52 cfs	0.2 –	T&Z	0.7 cfs	1.6 cfs
		1.3			
		cfs			
Prelimir	nary Flow Re	1 cfs	3 cfs		



Lynx Creek (Headwaters to the conf. with North Fork White River)



Brook Trout Fishery

Date	Q measured	40%-	Hydraulic	Flow Meeting Two	Flow Meeting Three
		250%	Equation	Criteria	Criteria
7/11/2017	1.72 cfs	0.7 – 4.3 cfs	Manning's	Out of Range	
7/11/2017	1.15 cfs	0.5 – 2.9 cfs	Manning's	0.7 cfs	1.0 cfs

Mirror Creek (Headwaters to conf. with North Fork White River)



Q measured	40%-	Hydraulic	Flow Meeting Two	Flow Meeting Three
	250%	Equation	Criteria	Criteria
2.7 cfs	1.1 –	Manning's	0.5 cfs	2.7 cfs
	6.7 cfs			
2.7 cfs	1.1 -	Manning's	2.3 cfs	3.0 cfs
	6.7 cfs			
Preliminary Flow Recommendation:			1.4 cfs	2.9 cfs
	2.7 cfs 2.7 cfs	250% 2.7 cfs 1.1 – 6.7 cfs 2.7 cfs 1.1 – 6.7 cfs	250% Equation 2.7 cfs	250% Equation Criteria 2.7 cfs 1.1 – Manning's 0.5 cfs 6.7 cfs 0.5 cfs 0.5 cfs 2.7 cfs 1.1 – Manning's 2.3 cfs 6.7 cfs 0.5 cfs 0.5 cfs 0.5 cfs

Picket Pin Creek (Headwaters to the conf. with North Fork White River)



Brook Trout Fishery

Date	Q	40%-	Hydraulic	Flow	Flow
	measu	250%	Equation	Meeting	Meeting
	red			2 Criteria	3 Criteria
7/11/17	0.91	0.4 –	Manning'	0.9 cfs	Out of
	cfs	2.3	S		range
		cfs			
7/11/18	0.12	0.05 -	T&Z	0.4 cfs	2.5 cfs
	cfs	0.3			
		cfs			
Prelimina	ary Flow	0.65 cfs	2.5 cfs		



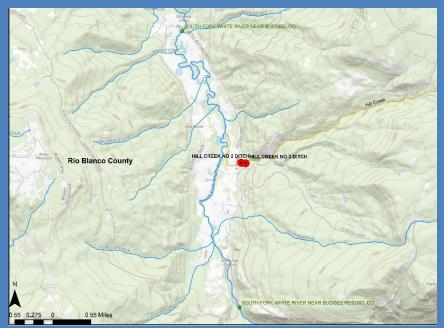
East Marvine Creek (Headwaters to conf. with Marvine Creek)



Brook Trout, Rainbow Trout, and Colorado River Cutthroat Trout Fishery

reminary Recross Results .							
Date	Q measured	40%-	Hydraulic	Flow Meeting Two	Flow Meeting Three		
		250%	Equation	Criteria	Criteria		
7/10/2018	26.8 cfs	10.7 – 67 cfs	T&Z	2.75 cfs	2.6 cfs		
7/10/2018	26.8 cfs	10.7 – 67 cfs	T&Z	1.7 cfs	4.4 cfs		
Preliminary Flow Recommendation:				2.15 cfs	3.6 cfs		

2020 ISF Recommendations – Water Division 6 Hill Creek (Headwaters to Hill Creek #2 & #3 Ditches)

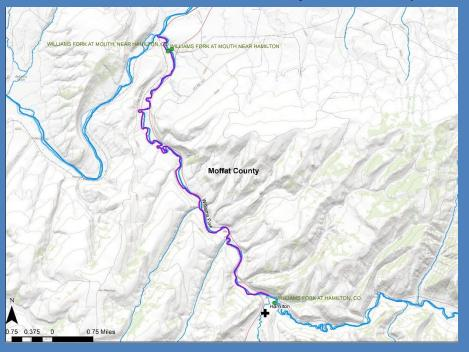




Date	Q measured	40%- 250%	Hydraulic Equation	Flow Meeting Two Criteria	Flow Meeting Three Criteria
9/12/2018	7.7 cfs	3.1 – 19.4 cfs	T&Z	1.3 cfs	2.0 cfs

2020 ISF Recommendations – Water Division 6

Williams Fork Yampa River (conf. Morapos Ck to conf. Yampa River)







Date	Q measured	40%-	Hydraulic	Flow Meeting Two	Flow Meeting Three
		250%	Equation	Criteria	Criteria
9/18/2018	5.7 cfs	2.3 –	T&Z	63 cfs	83 cfs
		14.3 cfs			

2020 ISF Recommendations - Water Division 4



- Cow Creek (USFS Boundary to conf. Uncompange River)
- Kelso Creek (Headwaters to conf. with Bear Gulch)
- Pine Creek (Headwaters to conf. with Morrow Point Res)





Upcoming Recommendations from New Partnerships with Various Federal Agencies

- National Parks Service
 - Curecanti NRA
- US Army Fort Carson Army Base
 - Little Turkey Creek, Little Fountain Creek, and Rock Creek



OTHER POTENTIAL ISF RECOMMENDATIONS FOR 2020

Division 1:

- Duck Creek/Unnamed trib to Duck Creek (outlet of Upper Square Top Lake to Lower Square Top Lake & outlet of Lower Square Top Lake to Duck Lake)
 - CPW Greenback trout recovery project
- North Fork Little Thompson and previously noted streams flowing through Larimer County CE's
- Redstone Creek (Headwaters to conf. with Buckhorn Creek)
 - New Larimer County CE

Division 6:

- Paradise Creek (Headwaters to conf. North Fork of the White River)
- South Fork of the White River (Flat Tops Wilderness Boundary to conf. with Swede Creek)
- Williams Fork of the Yampa River: Previously noted Morapos Creek, Waddle Creek, Pagoda Creek, and South Fork of the Williams Fork

Division 7:

Collaborative protection efforts with the Dolores TU Chapter and other stakeholders

