To: Clarence & Patricia Couthett P.O. Box 70929 Fairbanks, AK 99707

CRS LLC located at 64 Hyland Dr Unit B, Evergreen, CO 80439, has filed an application for a Limited Impact (110d) Designated Mining Reclamation Permit. The proposed mine is known as the East Leavenworth Lode Claim, and is located at or near Section 14, Township 3S, Range 73W, 6th Prime Meridian along Virginia Canyon Rd, Central City, CO 80427.

The proposed date of commencement is May 1st, 2025, the proposed date of completion is June 31st, 2027. The proposed future use of the land is Rural Residential. Additional information and a tentative decision date may be obtained from the Division of Reclamation, Mining, and Safety, 1313 Sherman Street, Room 215, Denver, Colorado 80203, (303) 866-3567, https://drms.colorado.gov/boards/mined-landreclamation-board, or at the Gilpin County Clerk and Recorder's Office; 203 Eureka Street, Central City, CO 80427, or the above-named applicant.

Comments must be in writing and must be received by the Division of Reclamation, Mining, and Safety by 4:00p/m on 3/3/2025.

Please note that under the provisions of C.R.S. 34-32-101U et seq. Comments related to noise, truck traffic, hours of operation, visual impacts, effects on property values and other social or economic concerns are the issues not subject to this Office's jurisdiction. These Subjects, and similar ones, are typically addressed by your local governments, rather than the Division of Reclamation, Mining, and Safety or the Mined Land **Reclamation Board.**

CRSLLC 64 HYLAND DR UNIT B EVERGREEN, CO 80439

All the second sec



CLARENCE & PATRICIA CONTHETT PO Box 70979 FARBANKS, AK 29707



To:

Ernest Floyd Atencio & Nancy Ann 9301 Monaco St. Henderson, CO 80640

CRS LLC located at 64 Hyland Dr Unit B, Evergreen, CO 80439, has filed an application for a Limited Impact (110d) Designated Mining Reclamation Permit. The proposed mine is known as the East Leavenworth Lode Claim, and is located at or near Section 14, Township 3S, Range 73W, 6th Prime Meridian along Virginia Canyon Rd, Central City, CO 80427.

The proposed date of commencement is May 1st, 2025, the proposed date of completion is June 31st, 2027. The proposed future use of the land is Rural Residential. Additional information and a tentative decision date may be obtained from the Division of Reclamation, Mining, and Safety, 1313 Sherman Street, Room 215, Denver, Colorado 80203, (303) 866-3567, https://drms.colorado.gov/boards/mined-landreclamation-board, or at the Gilpin County Clerk and Recorder's Office; 203 Eureka Street, Central City, CO 80427, or the above-named applicant.

Comments must be in writing and must be received by the Division of Reclamation, Mining, and Safety by 4:00p/m on 3/3/2025.

Please note that under the provisions of C.R.S. 34-32-101U et seq. Comments related to noise, truck traffic, hours of operation, visual impacts, effects on property values and other social or economic concerns are the issues not subject to this Office's jurisdiction. These Subjects, and similar ones, are typically addressed by your local governments, rather than the Division of Reclamation, Mining, and Safety or the Mined Land Reclamation Board.

CRS LLC 64 HYLAND DR UNIT B EVER-GREEN, CO BOU39



ERNEST FLOYD ATENCIO & NANCY ANN 9301 MONACO ST. HENDERSON, CO 80640



\$6.35! US POSTAGE FIRST-CLASS IMI 063S12901616 80122 000008968 Increased and the second

E R.

Please note that L to noise, truck the other social or c These Subjects rather than the Reclamation

To: Judy K. Mayfield 3302 CR 7630 Lubbock, TX 79423

CRS LLC located at 64 Hyland Dr Unit B, Evergreen, CO 80439, has filed an application for a Limited Impact (110d) Designated Mining Reclamation Permit. The proposed mine is known as the East Leavenworth Lode Claim, and is located at or near Section 14, Township 3S, Range 73W, 6th Prime Meridian along Virginia Canyon Rd, Central City, CO 80427.

The proposed date of commencement is May 1st, 2025, the proposed date of completion is June 31st, 2027. The proposed future use of the land is Rural Residential. Additional information and a tentative decision date may be obtained from the Division of Reclamation, Mining, and Safety, 1313 Sherman Street, Room 215, Denver, Colorado 80203, (303) 866-3567, https://drms.colorado.gov/boards/mined-land-reclamation-board, or at the Gilpin County Clerk and Recorder's Office; 203 Eureka Street, Central City, CO 80427, or the above-named applicant.


Comments must be in writing and must be received by the Division of Reclamation, Mining, and Safety by 4:00p/m on 3/3/2025.

Please note that under the provisions of C.R.S. 34-32-101U <u>et seq</u>. Comments related to noise, truck traffic, hours of operation, visual impacts, effects on property values and other social or economic concerns are the issues not subject to this Office's jurisdiction. These Subjects, and similar ones, are typically addressed by your local governments, rather than the Division of Reclamation, Mining, and Safety or the Mined Land Reclamation Board.

CRS LLC 64 HYLPND DR UNIT B EVERGREEN, CO BOUZG



JUDY K. MAYFIELD 3302 CR 7630 LIBBOCK, TX 79423



To: John Kittredge P.O. Box 403 Central City, CO 80427

CRS LLC located at 64 Hyland Dr Unit B, Evergreen, CO 80439, has filed an application for a Limited Impact (110d) Designated Mining Reclamation Permit. The proposed mine is known as the East Leavenworth Lode Claim, and is located at or near Section 14, Township 3S, Range 73W, 6th Prime Meridian along Virginia Canyon Rd, Central City, CO 80427.

The proposed date of commencement is May 1st, 2025, the proposed date of completion is June 31st, 2027. The proposed future use of the land is Rural Residential. Additional information and a tentative decision date may be obtained from the Division of Reclamation, Mining, and Safety, 1313 Sherman Street, Room 215, Denver, Colorado 80203, (303) 866-3567, https://drms.colorado.gov/boards/mined-land-reclamation-board, or at the Gilpin County Clerk and Recorder's Office; 203 Eureka Street, Central City, CO 80427, or the above-named applicant.


Comments must be in writing and must be received by the Division of Reclamation, Mining, and Safety by 4:00p/m on 3/3/2025.

Please note that under the provisions of C.R.S. 34-32-101U <u>et seq</u>. Comments related to noise, truck traffic, hours of operation, visual impacts, effects on property values and other social or economic concerns are the issues not subject to this Office's jurisdiction. These Subjects, and similar ones, are typically addressed by your local governments, rather than the Division of Reclamation, Mining, and Safety or the Mined Land Reclamation Board.

CRS LLC 64 HYLAND DR UNIT B EVERGREEN, CO 80439



JOHN KITTREDGE P.O. Box 403 CENTRAL CITY, CO 80427





To:

Lynne R Otto & Susan J Kreutzer 718 Count Pourtales Dr. Colorado Springs, CO 80906

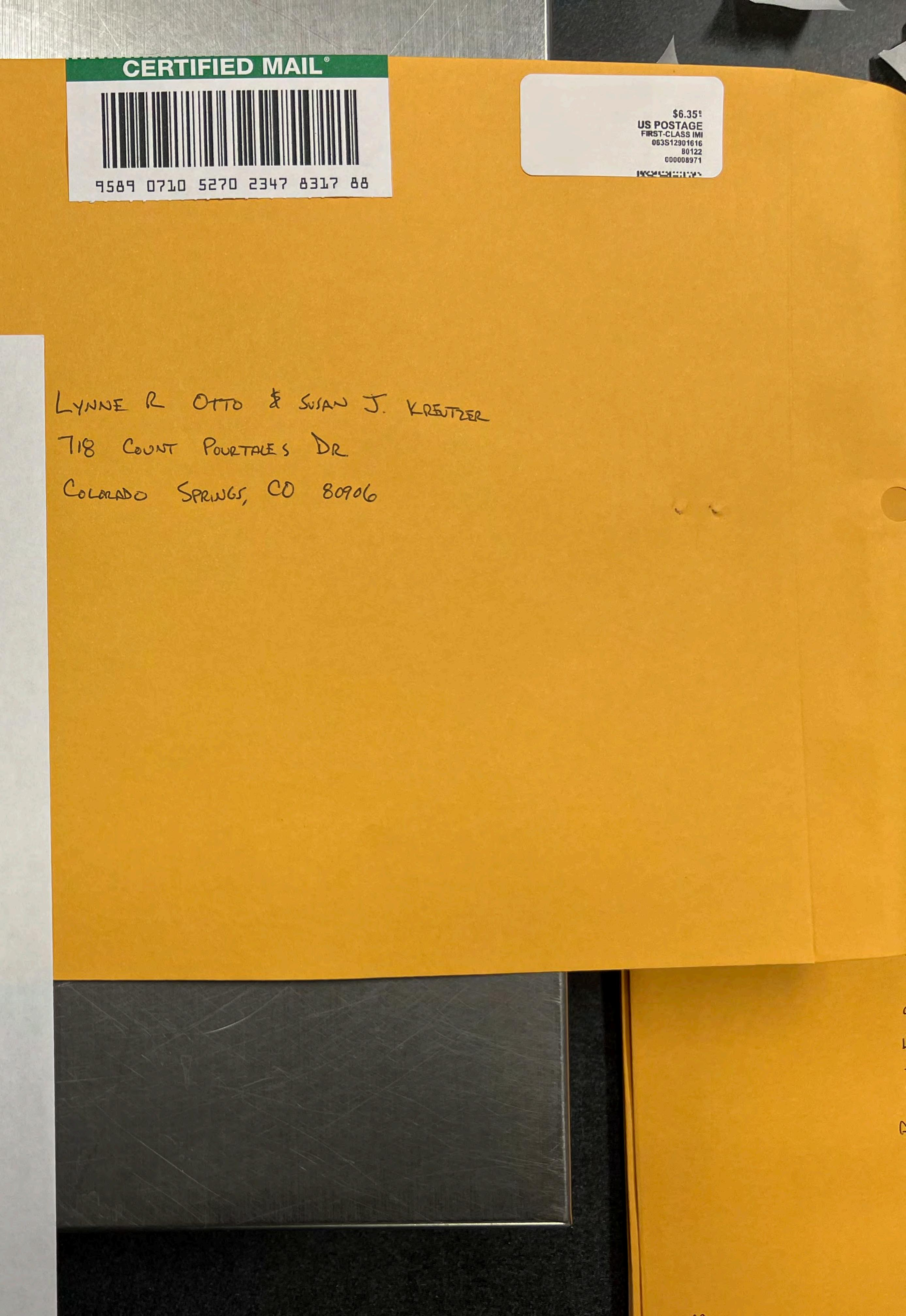
CRS LLC located at 64 Hyland Dr Unit B, Evergreen, CO 80439, has filed an application for a Limited Impact (110d) Designated Mining Reclamation Permit. The proposed mine is known as the East Leavenworth Lode Claim, and is located at or near Section 14, Township 3S, Range 73W, 6th Prime Meridian along Virginia Canyon Rd, Central City, CO 80427.

The proposed date of commencement is May 1st, 2025, the proposed date of completion is June 31st, 2027. The proposed future use of the land is Rural Residential. Additional information and a tentative decision date may be obtained from the Division of Reclamation, Mining, and Safety, 1313 Sherman Street, Room 215, Denver, Colorado 80203, (303) 866-3567, https://drms.colorado.gov/boards/mined-land-reclamation-board, or at the Gilpin County Clerk and Recorder's Office; 203 Eureka Street, Central City, CO 80427, or the above-named applicant.

Comments must be in writing and must be received by the Division of Reclamation, Mining, and Safety by 4:00p/m on 3/3/2025.

Please note that under the provisions of C.R.S. 34-32-101U <u>et seq</u>. Comments related to noise, truck traffic, hours of operation, visual impacts, effects on property values and other social or economic concerns are the issues not subject to this Office's jurisdiction. These Subjects, and similar ones, are typically addressed by your local governments, rather than the Division of Reclamation, Mining, and Safety or the Mined Land Reclamation Board.

CRS LLC 64 HYLAND DR UNIT B EVERGREEN, CO 80439



To:

Kristin Kae Didonato 9209 W 87th PI. Arvada, CO 80005

CRS LLC located at 64 Hyland Dr Unit B, Evergreen, CO 80439, has filed an application for a Limited Impact (110d) Designated Mining Reclamation Permit. The proposed mine is known as the East Leavenworth Lode Claim, and is located at or near Section 14, Township 3S, Range 73W, 6th Prime Meridian along Virginia Canyon Rd, Central City, CO 80427.

The proposed date of commencement is May 1st, 2025, the proposed date of completion is June 31st, 2027. The proposed future use of the land is Rural Residential. Additional information and a tentative decision date may be obtained from the Division of Reclamation, Mining, and Safety, 1313 Sherman Street, Room 215, Denver, Colorado 80203, (303) 866-3567, https://drms.colorado.gov/boards/mined-landreclamation-board, or at the Gilpin County Clerk and Recorder's Office; 203 Eureka Street, Central City, CO 80427, or the above-named applicant.

Comments must be in writing and must be received by the Division of Reclamation, Mining, and Safety by 4:00p/m on 3/3/2025.

Please note that under the provisions of C.R.S. 34-32-101U et seq. Comments related to noise, truck traffic, hours of operation, visual impacts, effects on property values and other social or economic concerns are the issues not subject to this Office's jurisdiction. These Subjects, and similar ones, are typically addressed by your local governments, rather than the Division of Reclamation, Mining, and Safety or the Mined Land Reclamation Board.

CRS LLC 64 HYLAND DE UNIT B EVERGREEN, CO 80439



KRISTIN KAE DIDONATO 9209 W 87TH PLACE ARVADA CO 80005





To: Bertram F. Rudolf Jr. P.O. Box 2302 Carmel, CA 93921

CRS LLC located at 64 Hyland Dr Unit B, Evergreen, CO 80439, has filed an application for a Limited Impact (110d) Designated Mining Reclamation Permit. The proposed mine is known as the East Leavenworth Lode Claim, and is located at or near Section 14, Township 3S, Range 73W, 6th Prime Meridian along Virginia Canyon Rd, Central City, CO 80427.

The proposed date of commencement is May 1st, 2025, the proposed date of completion is June 31st, 2027. The proposed future use of the land is Rural Residential. Additional information and a tentative decision date may be obtained from the Division of Reclamation, Mining, and Safety, 1313 Sherman Street, Room 215, Denver, Colorado 80203, (303) 866-3567, https://drms.colorado.gov/boards/mined-land-reclamation-board, or at the Gilpin County Clerk and Recorder's Office; 203 Eureka Street, Central City, CO 80427, or the above-named applicant.

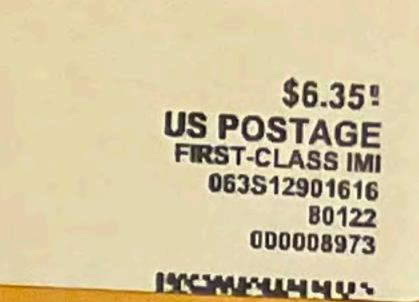
Comments must be in writing and must be received by the Division of Reclamation, Mining, and Safety by 4:00p/m on 3/3/2025.

Please note that under the provisions of C.R.S. 34-32-101U <u>et seq</u>. Comments related to noise, truck traffic, hours of operation, visual impacts, effects on property values and other social or economic concerns are the issues not subject to this Office's jurisdiction. These Subjects, and similar ones, are typically addressed by your local governments, rather than the Division of Reclamation, Mining, and Safety or the Mined Land Reclamation Board.

CRS LLC 64 HYLAND DE UNIT B EVERGREEN, CO BOU39



BERTRAM F. RUDOLF JR. P.D. Box 2302 CARMEL, CA 93921



N. 2.

PL Polze A 10 3

To: BLM 2465 S Townsend Ave Montrose, CO 81401

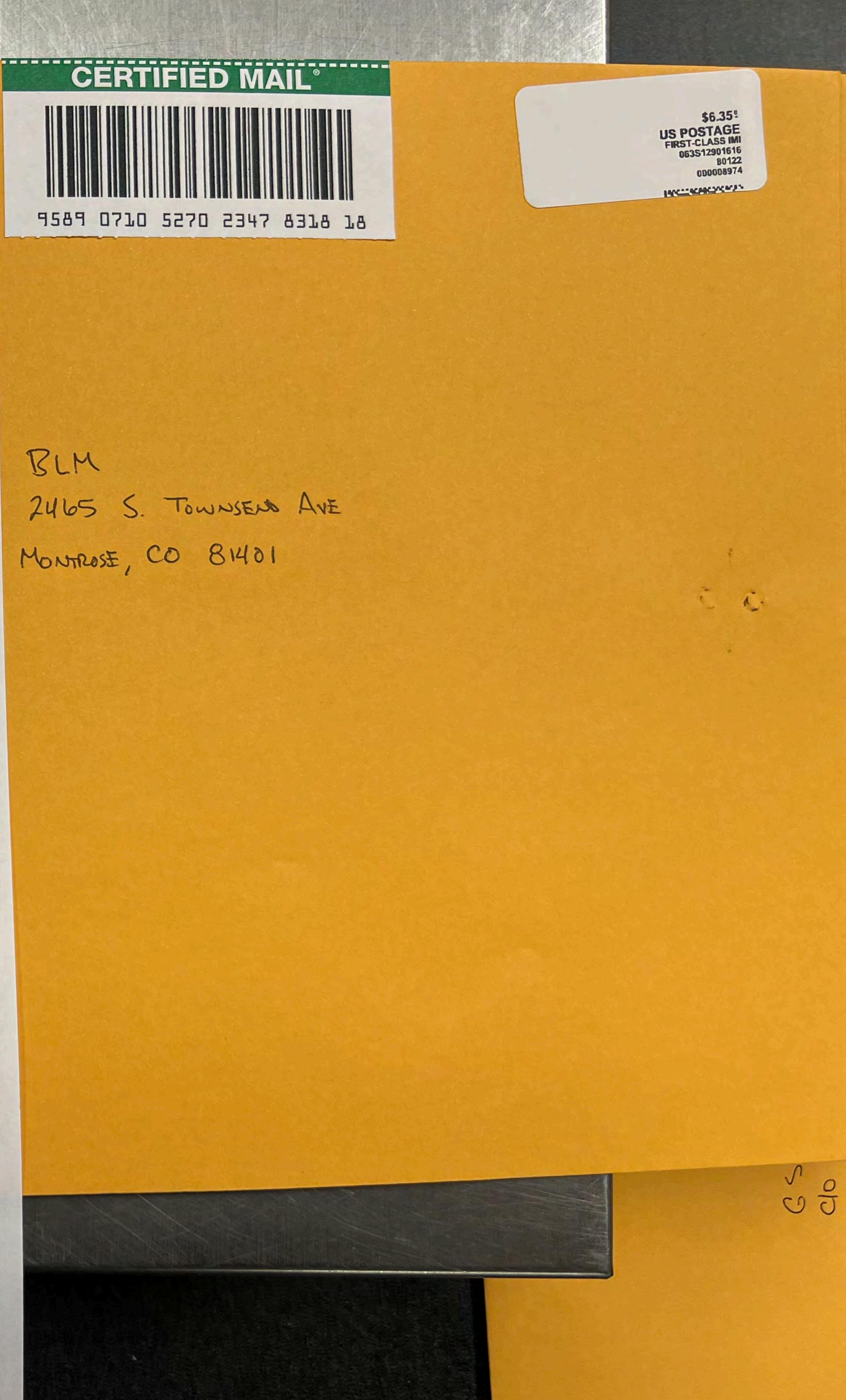
CRS LLC located at 64 Hyland Dr Unit B, Evergreen, CO 80439, has filed an application for a Limited Impact (110d) Designated Mining Reclamation Permit. The proposed mine is known as the East Leavenworth Lode Claim, and is located at or near Section 14, Township 3S, Range 73W, 6th Prime Meridian along Virginia Canyon Rd, Central City, CO 80427.

The proposed date of commencement is May 1st, 2025, the proposed date of completion is June 31st, 2027. The proposed future use of the land is Rural Residential. Additional information and a tentative decision date may be obtained from the Division of Reclamation, Mining, and Safety, 1313 Sherman Street, Room 215, Denver, Colorado 80203, (303) 866-3567, https://drms.colorado.gov/boards/mined-landreclamation-board, or at the Gilpin County Clerk and Recorder's Office; 203 Eureka Street, Central City, CO 80427, or the above-named applicant.

Comments must be in writing and must be received by the Division of Reclamation, Mining, and Safety by 4:00p/m on 3/3/2025.

Please note that under the provisions of C.R.S. 34-32-101U et seq. Comments related to noise, truck traffic, hours of operation, visual impacts, effects on property values and other social or economic concerns are the issues not subject to this Office's jurisdiction. These Subjects, and similar ones, are typically addressed by your local governments, rather than the Division of Reclamation, Mining, and Safety or the Mined Land Reclamation Board.

CRS LLC 64 HYLAND DR UNIT B EVERGREEN, CO BOH 39



BLM 2465 S. TOWNSEND AVE MONTROSE, CO 81401

To: GS&LLLC. C/O Mary Jostes 10051 Heatherwood PI. Highlands Ranch, CO 80126

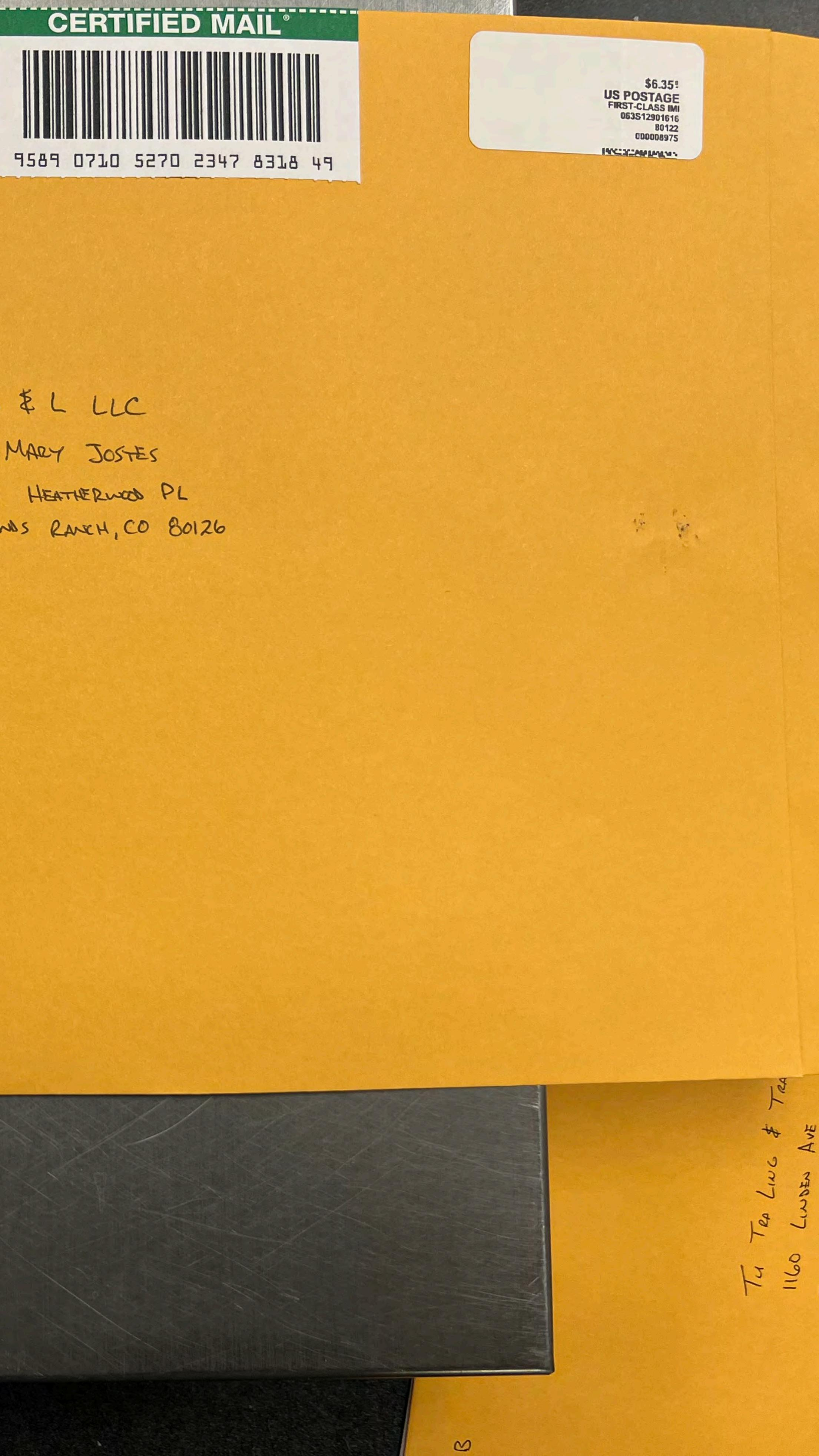
CRS LLC located at 64 Hyland Dr Unit B, Evergreen, CO 80439, has filed an application for a Limited Impact (110d) Designated Mining Reclamation Permit. The proposed mine is known as the East Leavenworth Lode Claim, and is located at or near Section 14, Township 3S, Range 73W, 6th Prime Meridian along Virginia Canyon Rd, Central City, CO 80427.

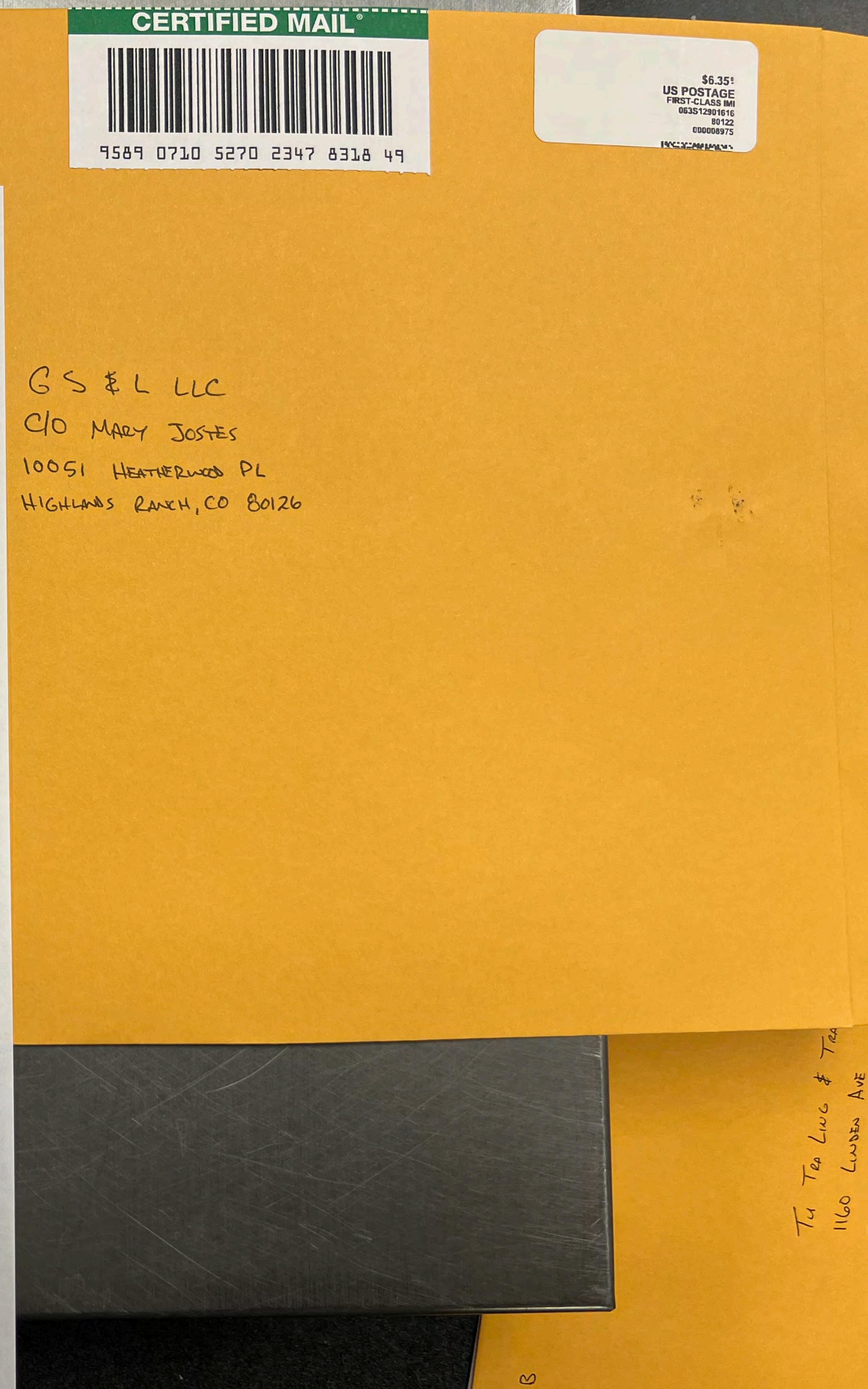
The proposed date of commencement is May 1st, 2025, the proposed date of completion is June 31st, 2027. The proposed future use of the land is Rural Residential. Additional information and a tentative decision date may be obtained from the Division of Reclamation, Mining, and Safety, 1313 Sherman Street, Room 215, Denver, Colorado 80203, (303) 866-3567, https://drms.colorado.gov/boards/mined-landreclamation-board, or at the Gilpin County Clerk and Recorder's Office; 203 Eureka Street, Central City, CO 80427, or the above-named applicant.

Comments must be in writing and must be received by the Division of Reclamation, Mining, and Safety by 4:00p/m on 3/3/2025.

Please note that under the provisions of C.R.S. 34-32-101U et seq. Comments related to noise, truck traffic, hours of operation, visual impacts, effects on property values and other social or economic concerns are the issues not subject to this Office's jurisdiction. These Subjects, and similar ones, are typically addressed by your local governments, rather than the Division of Reclamation, Mining, and Safety or the Mined Land Reclamation Board.

CRS LIC 64 AYLAND DR UNT B EVERGREEN, CO 80439





To: Crown Mining LLC 1420 Vance St #200 Lakewood, CO 80214

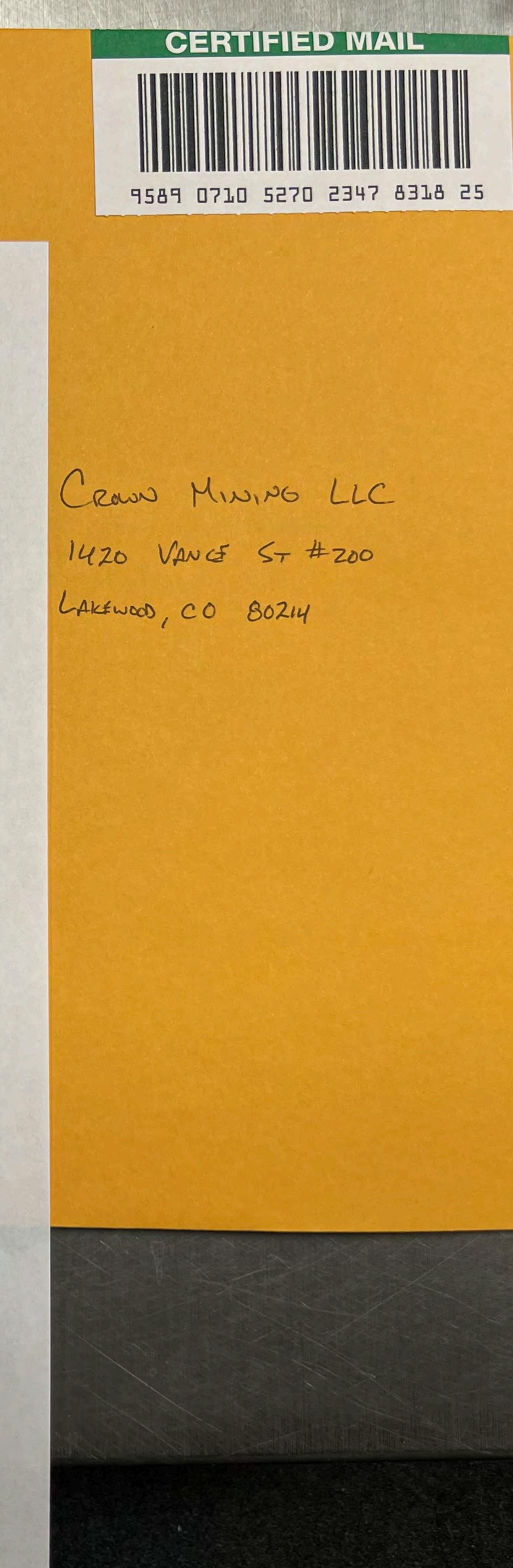
CRS LLC located at 64 Hyland Dr Unit B, Evergreen, CO 80439, has filed an application for a Limited Impact (110d) Designated Mining Reclamation Permit. The proposed mine is known as the East Leavenworth Lode Claim, and is located at or near Section 14, Township 3S, Range 73W, 6th Prime Meridian along Virginia Canyon Rd, Central City, CO 80427.

The proposed date of commencement is May 1st, 2025, the proposed date of completion is June 31st, 2027. The proposed future use of the land is Rural Residential. Additional information and a tentative decision date may be obtained from the Division of Reclamation, Mining, and Safety, 1313 Sherman Street, Room 215, Denver, Colorado 80203, (303) 866-3567, https://drms.colorado.gov/boards/mined-land-reclamation-board, or at the Gilpin County Clerk and Recorder's Office; 203 Eureka Street, Central City, CO 80427, or the above-named applicant.

Comments must be in writing and must be received by the Division of Reclamation, Mining, and Safety by 4:00p/m on 3/3/2025.

Please note that under the provisions of C.R.S. 34-32-101U <u>et seq</u>. Comments related to noise, truck traffic, hours of operation, visual impacts, effects on property values and other social or economic concerns are the issues not subject to this Office's jurisdiction. These Subjects, and similar ones, are typically addressed by your local governments, rather than the Division of Reclamation, Mining, and Safety or the Mined Land Reclamation Board.

CRS LLC 64 HYLAND DE UNIT B EVERGREEN, CO 80439



ALL LA MA

\$6.35! US POSTAGE FIRST-CLASS IMI 063S12901616 80122 000008976

1 A.

To:

Tu Tra Ling & Tracy & Pan Mei Muei 1160 Linden Ave Boulder, CO 80403

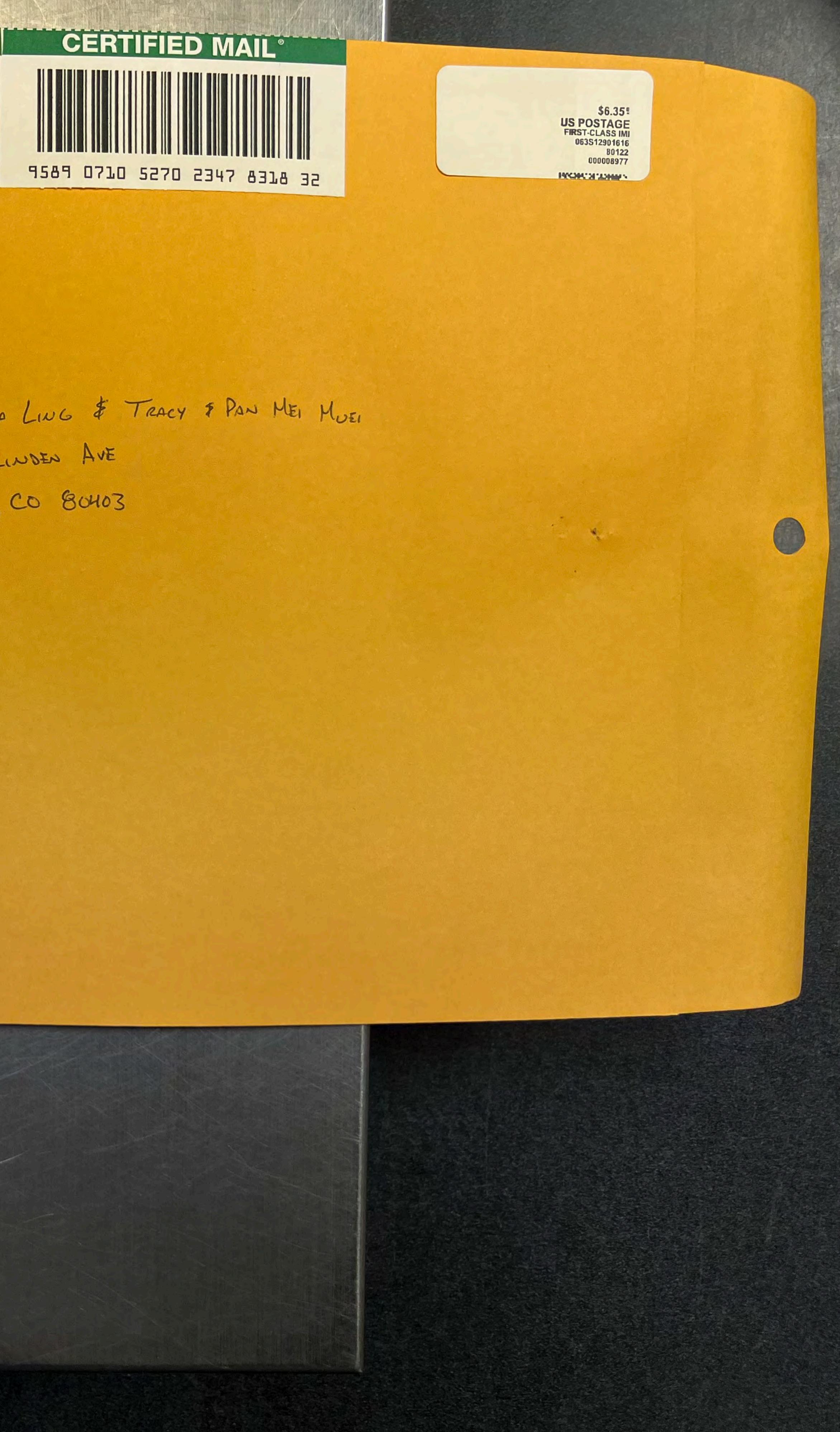
CRS LLC located at 64 Hyland Dr Unit B, Evergreen, CO 80439, has filed an application for a Limited Impact (110d) Designated Mining Reclamation Permit. The proposed mine is known as the East Leavenworth Lode Claim, and is located at or near Section 14, Township 3S, Range 73W, 6th Prime Meridian along Virginia Canyon Rd, Central City, CO 80427.

The proposed date of commencement is May 1st, 2025, the proposed date of completion is June 31st, 2027. The proposed future use of the land is Rural Residential. Additional information and a tentative decision date may be obtained from the Division of Reclamation, Mining, and Safety, 1313 Sherman Street, Room 215, Denver, Colorado 80203, (303) 866-3567, https://drms.colorado.gov/boards/mined-landreclamation-board, or at the Gilpin County Clerk and Recorder's Office; 203 Eureka Street, Central City, CO 80427, or the above-named applicant.

Comments must be in writing and must be received by the Division of Reclamation, Mining, and Safety by 4:00p/m on 3/3/2025.

Please note that under the provisions of C.R.S. 34-32-101U et seq. Comments related to noise, truck traffic, hours of operation, visual impacts, effects on property values and other social or economic concerns are the issues not subject to this Office's jurisdiction. These Subjects, and similar ones, are typically addressed by your local governments, rather than the Division of Reclamation, Mining, and Safety or the Mined Land Reclamation Board.

CRS LIC 64 HYLAND DR UNIT B EVERGREEN, CO 80439



TU TRA LING & TRACY & PAN MEI MUEI 1160 LINDEN AVE BOULDER, CO 80403