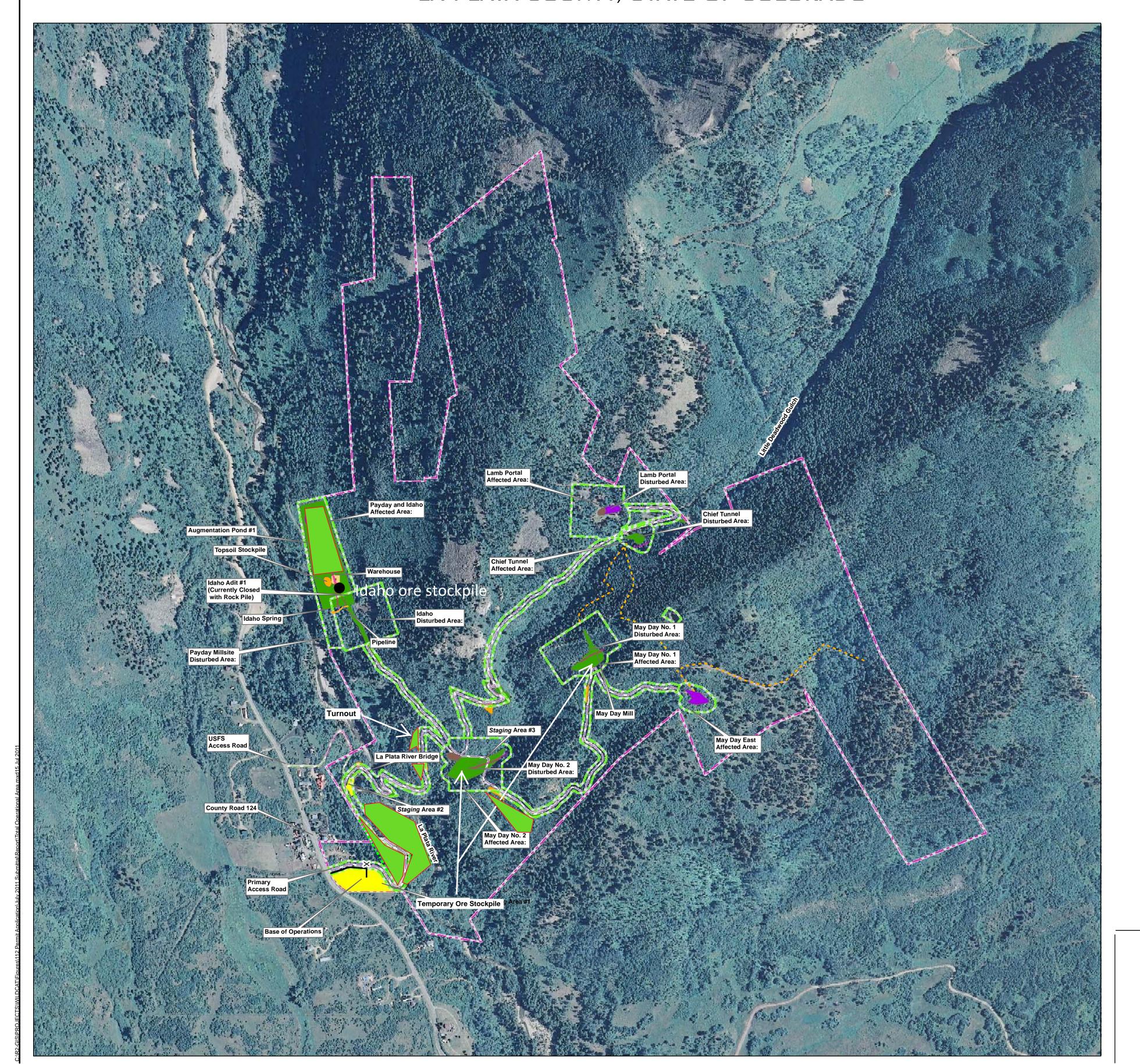
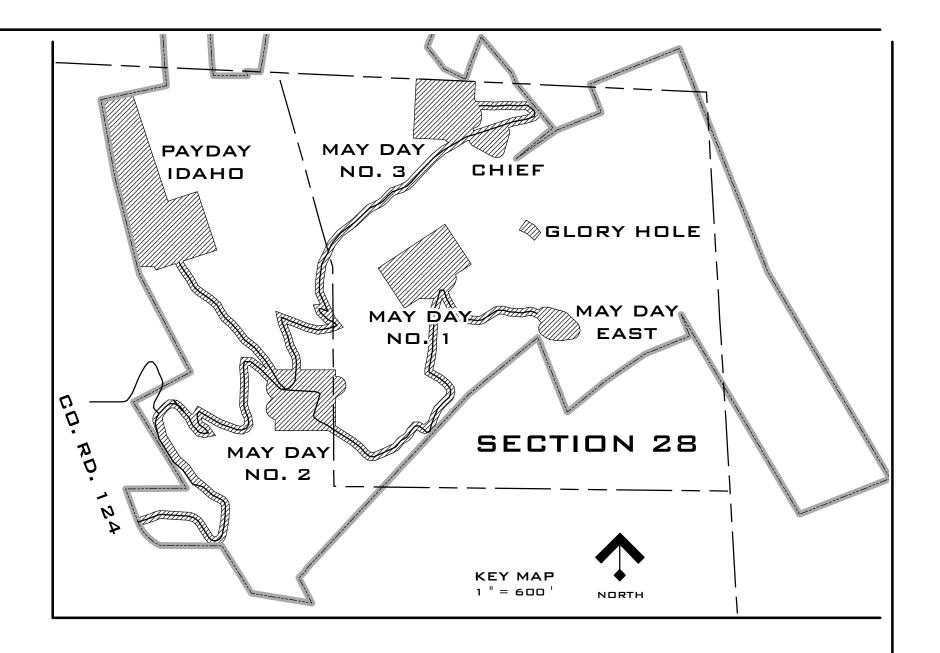
SUNRISE MINING COMPANY, LLC

LOCATED IN SECTION 21 AND SECTION 28 T. 36 N., R. 11 W., N.M.P.M. LA PLATA COUNTY, STATE OF COLORADO





Legend

Permit Boundary (274.7 acres)

Affected Area

Augmentation Pond

Maintenance and Core Storage

Construction Lay Down Area

Run of Mine Rock Storage

Surface Ore Stockpile

To be Seeded

Snow Storage Area

—— Access Road

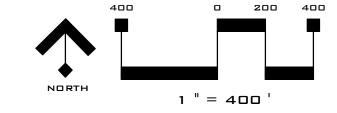
Private Access Subject to Obtaining USFS Special Use Permit Approval


USFS- Special Use Permit- Access Permit

→ Idaho Spring

—×— Culvert

Proposed Utility





LANDSCAPE ARCHITECTURE LAND SURVEYING

5555 DTC Parkway, Suite A-4000 COLORADO 80111 Greenwood Village, Colorado 80111 Office: (303) 832-7664 P 303 770 5600 F 303 770 2349 CLCASSOC.COM Fax: (303) 832-7469 ARCHITECTURE

MAY DAY AND IDAHO MINE COMPLEX LA PLATA COUNTY, COLORADO

TOTAL OPERATIONAL AREA

FIGURE C-4

DESCRIPTION