

To: Site File

From: Eric Scott DRMS EPS II

Date: Sept 8, 2021

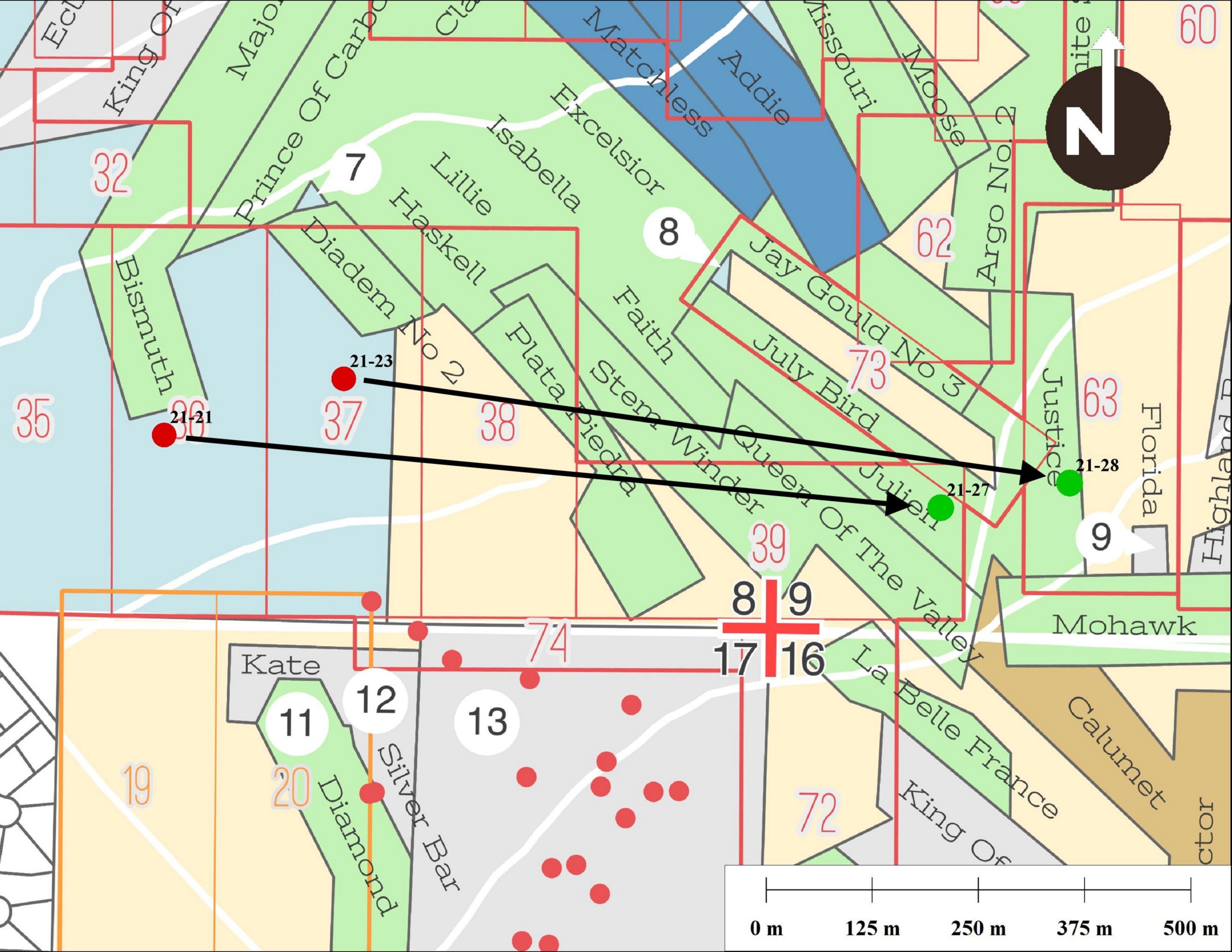
Re: Kate2 NOI, MD2 Summary.

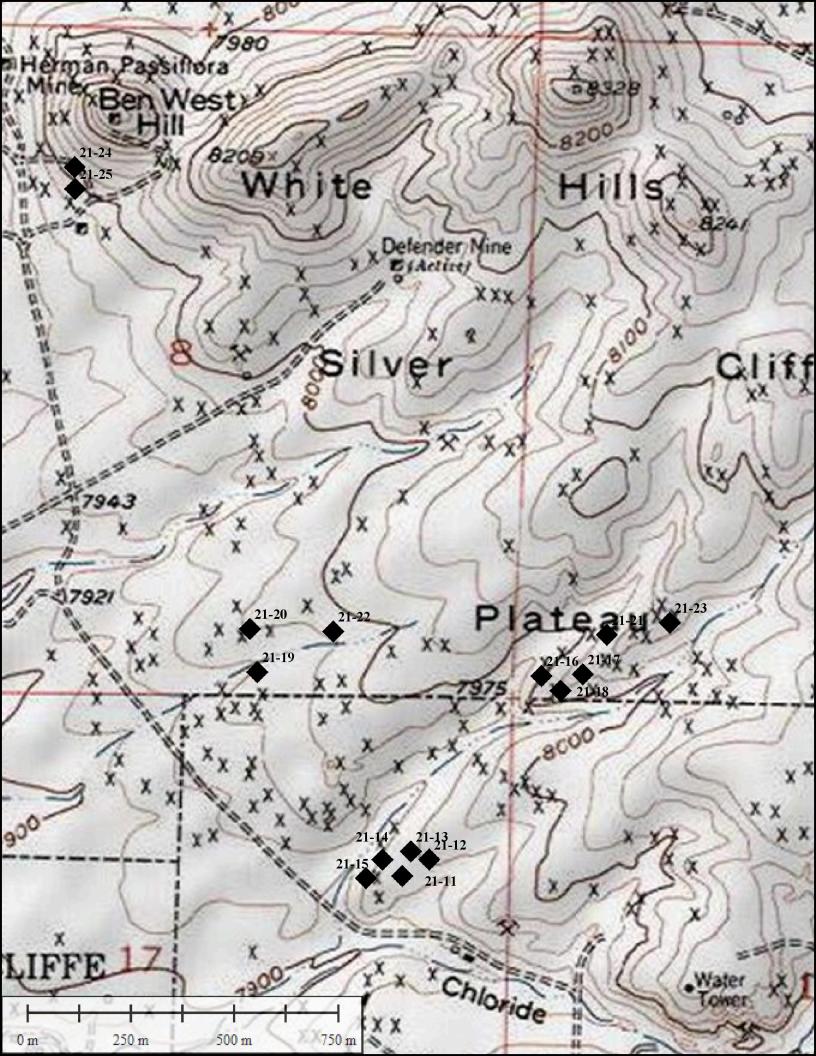
My hope is that this memo and attachments will clarify the purpose of MD2 and the associated materials.

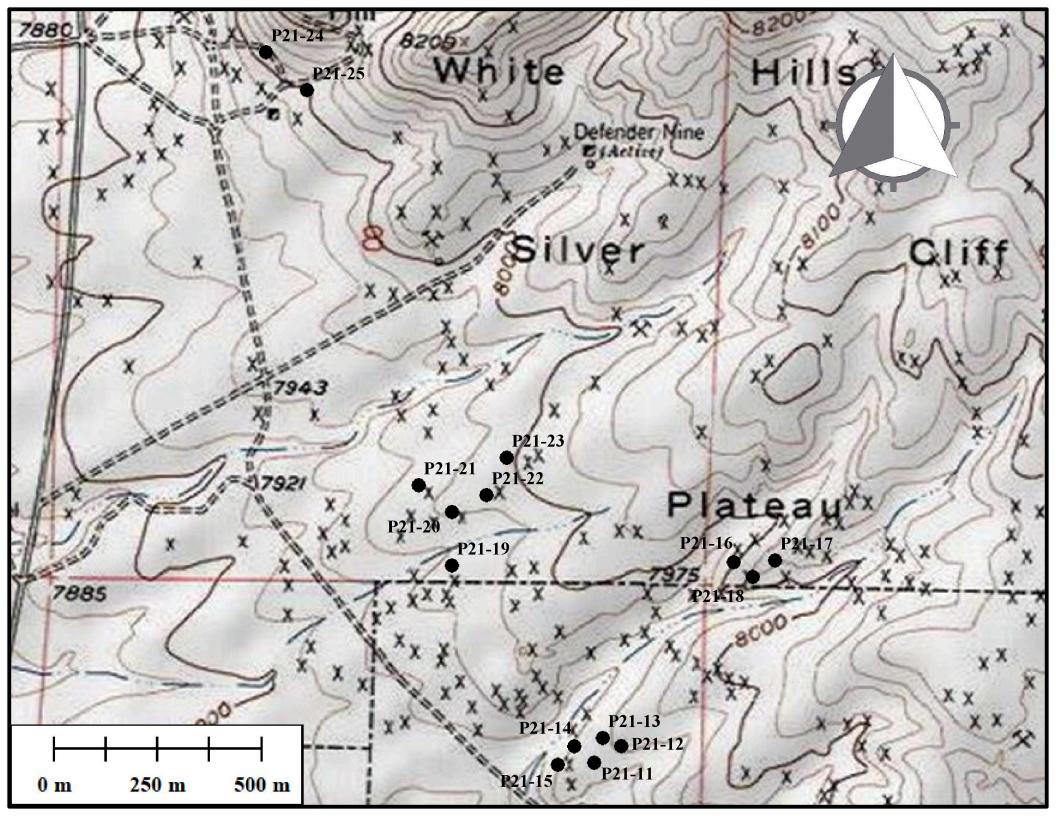
Very simply, MD2 moved the locations of borings 21-21 and 21-23. No additional borings were authorized - only the re-location of borings 21-21 and 21-23. One of the new maps provided (showing claim names) shows that these locations would be renamed to 21-27, and 21-28, however this is NOT the case. The original boring names will be retained as shown on the other maps and provided spreadsheet of GPS locations. The new locations are on private land held owned by William Tezak and an updated ROE was provided.

All the materials submitted for MD2 and attached to this memo are available for public review (as with all other Kate2 materials) per my phone conversations with Harald Hoegberg, who submitted MD2 as a representative of Viscount.









Bill Tezak

312 South 10th Street, Canyon City, CO 80206 (719) 588-7916 phone

September 7, 2021

Viscount Mining 1111W. George Street **Suite 1720** Vancouver, BC V6B 274 Canada

Regarding: Permission to access primarily to the Tezak Claims and the abandoned claims and all other mining claims in Custer County, Colorado.

Dear Sirs:

This letter grants Viscount Mining's officers, directors, managers, consultants, workers, and representatives permission to access, evaluate and work on the claims listed below and other mining claims in Custer County, Colorado.

Patents: La Belle France Plata Piedra Stem Winder Queen of the Valley Julien Justice

Notary:

Sept. 7, 2021 by STATE ON NOTARY MY COMMISSION

Rymeth Paisarell Notary

Colonado.

LYNNETTE PASSARELLI NOTARY PUBLIC

LYNNETTE PASSARELLI NOTARY PUBLIC STATE OF COLORADO NOTARY ID 20024011594 MY COMMISSION EXPIRES MAY 0