


2024 Instream Flow Proposals






Water Division 4 Canyon Creek





Natural Environment

- No existing ISF right
- Brook and brown trout fishery documented by CPW (fish observed during cross section)
- Colorado Natural
 Heritage Program
 Level 4 Potential
 Conservation Area for
 unique riparian
 community; Thinleaf
 Alder/Mesic Forb
 Riparian Shrubland
 community and
 mesic forbs wet
 shrubland and
 montane wet
 meadows









R2Cross Assessment

Hydraulic Criteria

- 1 ft./sec Average Velocity
- 50% Wetted Perimeter Average Depth

Flow Recommendations


 Flow recommendations meet 3 of 3 hydraulic criteria



Preliminary ISF Rates

Cross Section (Date)	Measured Discharge (cfs)	Bankfull Top Width (ft)	Flow Recommendation to meet 2 of 3 Criteria (cfs) ^{2,3}	Flow Recommendation to meet 3 of 3 Criteria (cfs) ⁴
Canyon Creek #1 (6-22-23)	29.2	16.95	1.44	4.57
Canyon Creek #1 (9-14-23)	3.27	16.43	2.39	4.18
Canyon Creek #2 (9-14-23)	3.39	13.34	0.59	4.88
		Average:	1.5	4.5

Water Availability



Physical Availability

- R2Cross
- No gage data available
- CSUflow18 modeling program

Legal Availability

No diversions



Stakeholders

US Forest Service

Gunnison County

The Upper Gunnison River Water Conservancy District

Instream	Upper	Lower	Total	Land Ownership	
Flow Reach	Terminus	Terminus	Length (miles)	Private (%)	Public (%)
				Riparian	Riparian
Canyon	Headwaters	Confluence of	8.6	Corridor	Corridor
Creek		Tomichi		0.2%	99.8%
		Creek and		Watershed	Watershed
		Canyon		Composition	Composition
		Creek		0.2%	99.8%
				The state of the s	
			4.		
1	and a				


Water Division 4

Cabin Creek

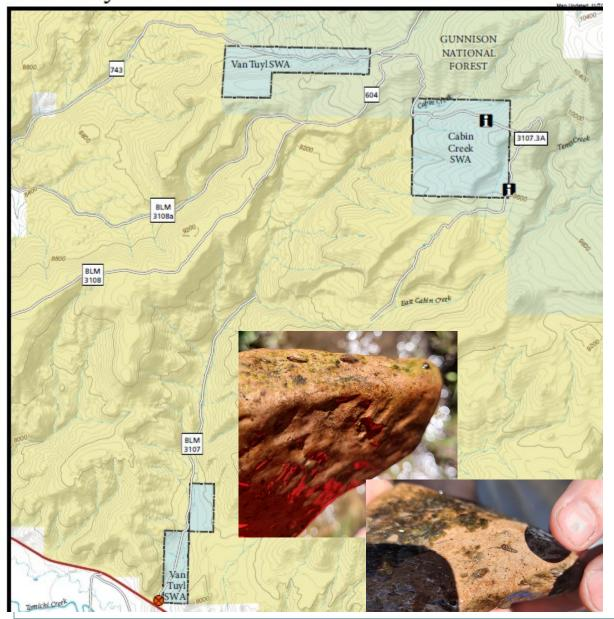


Instream Flow

No existing CWCB ISF right on Cabin Creek



Van Tuyl & Cabin Creek State Wildlife Areas




Natural Environment

- No existing instream flow right on Cabin Creek
- Cabin Creek
 supports the Cabin
 Creek and Van Tuyl
 State Wildlife areas
- Diverse riparian area and macro community
- Historic beaver complexes

Preliminary ISF Rates

Cross Section (Date & Location)	Measured Discharge (cfs)	Bankfull Top Width¹ (ft)	Flow Recommendation (cfs) to meet 2 of 3 Criteria (cfs) ^{2,3}	Summer Flow Recommendation to meet 3 of 3 Criteria (cfs)
Cabin Creek #1 (6- 21-23)	0.32	5.16	0.39	1.1 ⁵
Cabin Creek #2 (6- 21-23)	0.32	4.57	0.25	0.98
		Average:	0.32	1.1

Water Availability



Physical

- CSUFlow18 Model
- R2Cross

Legal

- Van Tuyl Ditches 1 & 2
 (0.4cfs;1.2 cfs 2009)
- Cabin Creek 0.65 cfs;3.35cfs 1877)
- Springs scattered throughout the basin



Stakeholders

Colorado Parks and Wildlife

Bureau of Land Management

United States Forest Service

Gunnison County

The Upper Gunnison River Water Conservancy District

Instream Flow	Upper	Lower	Total	Land Ownership	
Reach	Terminus	Terminus	Length	Private (%)	Public (%)
			(miles)		
	Headwaters	Cabin Creek		Riparian	Riparian
Cabin		Ditch	7.9	Corridor	Corridor
Creek			, ,	0%	100%
				Watershed	Watershed
				Composition	Composition
				0%	100%

Questions?

Julie Nania Office@hccacb.org

Bart Miller Bart.miller@westernresources.org

Laura Belanger Laura.belanger@westernresources.org

