# 2017 Instream Flow Proposal


# HIGH COUNTRY CONSERVATION ADVOCATES

&

WESTERN RESOURCE ADVOCATES

### 2017 Recommendation Emphasis

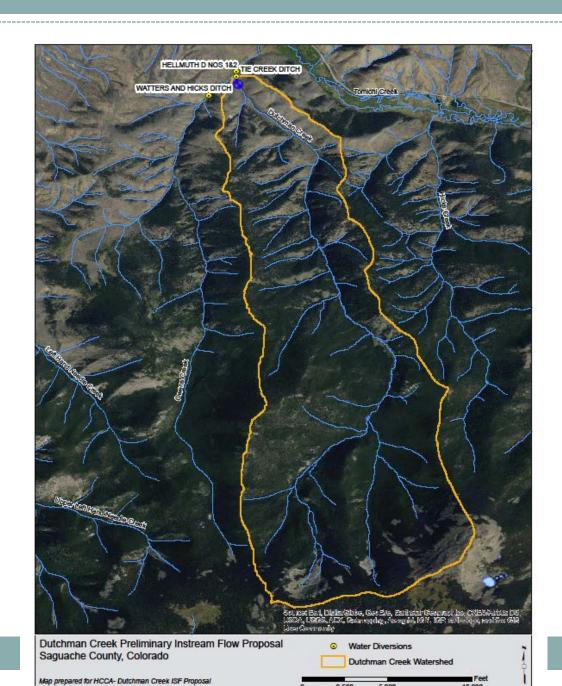
Creeks without existing ISF rights to "preserve the natural environment to a reasonable degree" by current R2CROSS standards



# **Water Division 4**



#### Dutchman Creek Watershed






#### Natural Environment

- Fishery
- Healthyriparianareafeaturingalders andwillows

# **Dutchman Creek**



#### **Current R2CROSS Criteria**

#### **Hydraulic Criteria**

- 1 ft./sec Average Velocity
- 50% Wetted Perimeter
- Average Depth 1% of Top Width

#### Flow Recommendations

- Winter flow meets 2 of 3 hydraulic criteria
- Spring 2017 R2CROSS to obtain revised summer recommendations



#### **Dutchman Creek**

**Proposed ISF rates** 

Summer (Apr. 15- Oct. 15) TBD

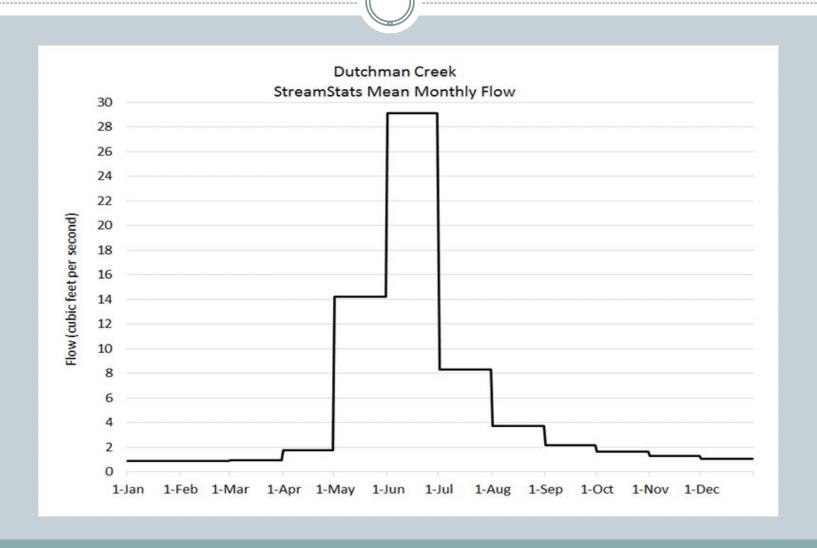
Winter (Oct. 16<sup>-</sup> Apr. 14) .47 cfs

## **Water Availability**



- Headwaters stream
- Originates on USFS lands
- No gage data available
- No diversions on creek

# **Water Availability**





#### **Stakeholders**

US Forest Service

Colorado Parks & Wildlife

**Saguache County** 

Water rights owners

The Upper Gunnison River Water Conservancy District

